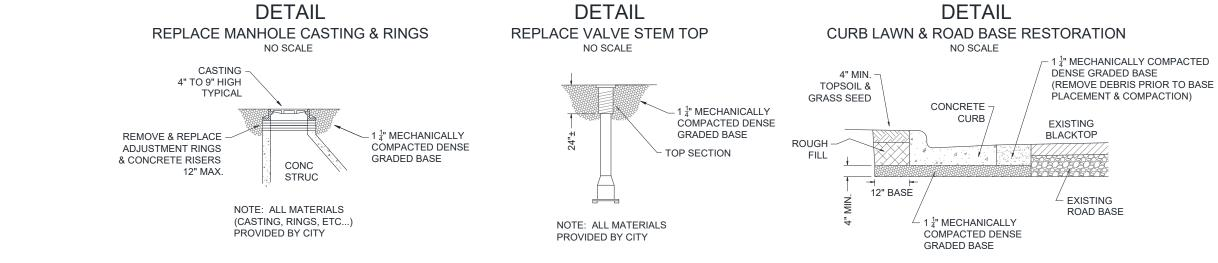


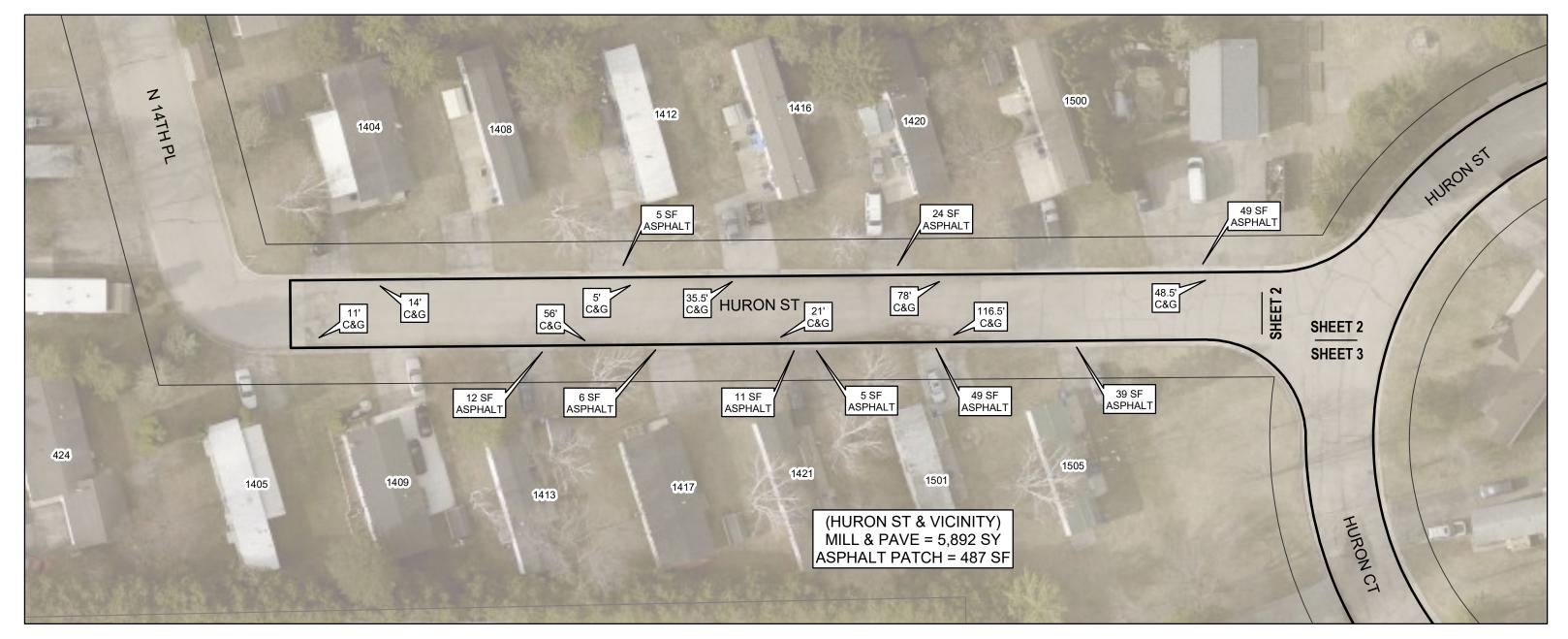
N 18TH PL, JEFFERSON DR & IOWA ST

SHEET 4 OF 5

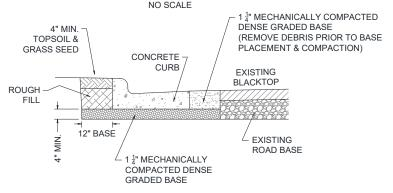
80



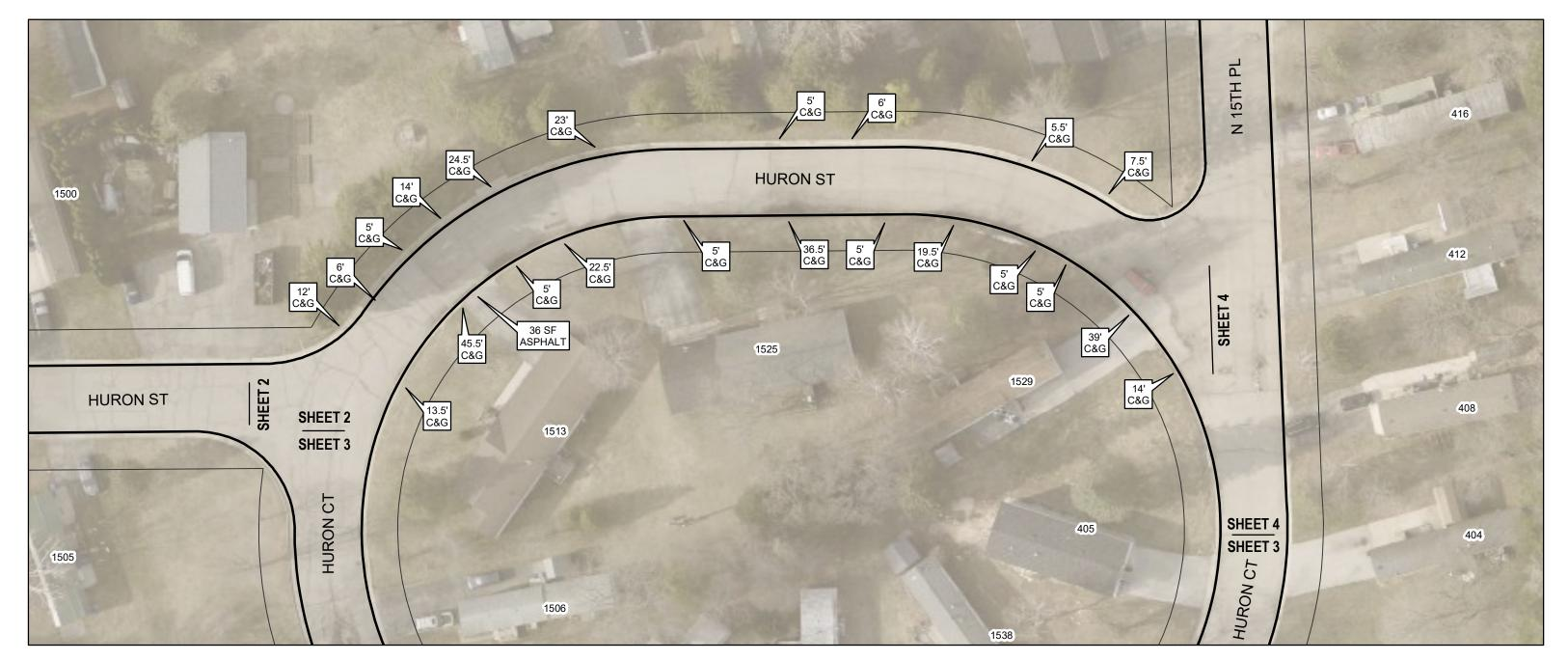




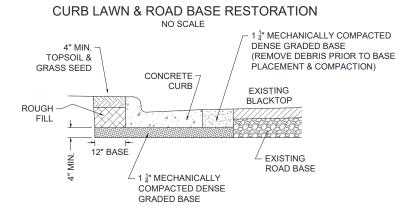
## DETAIL CURB LAWN & ROAD BASE RESTORATION NO SCALE



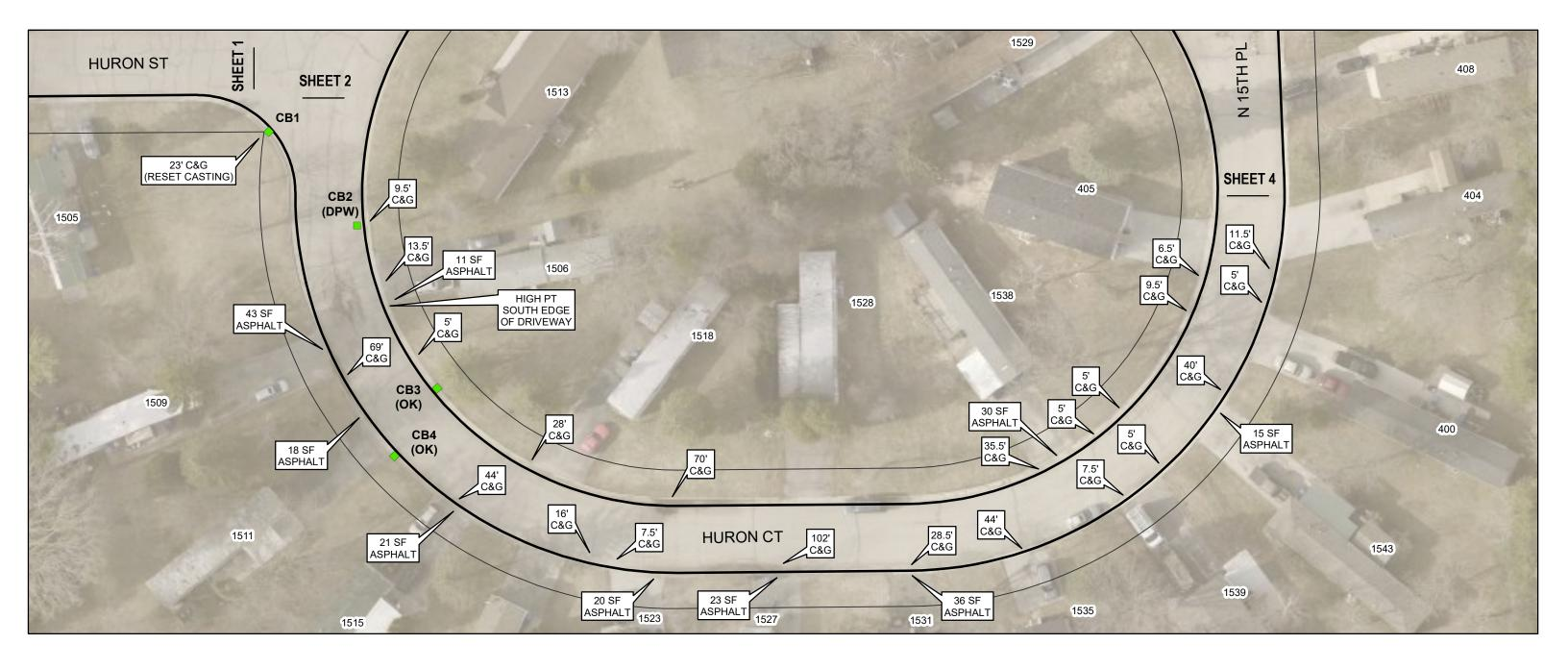




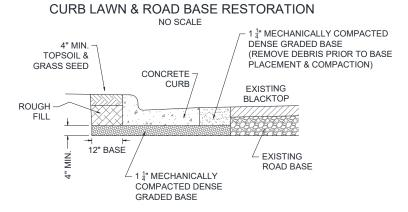
## DETAIL



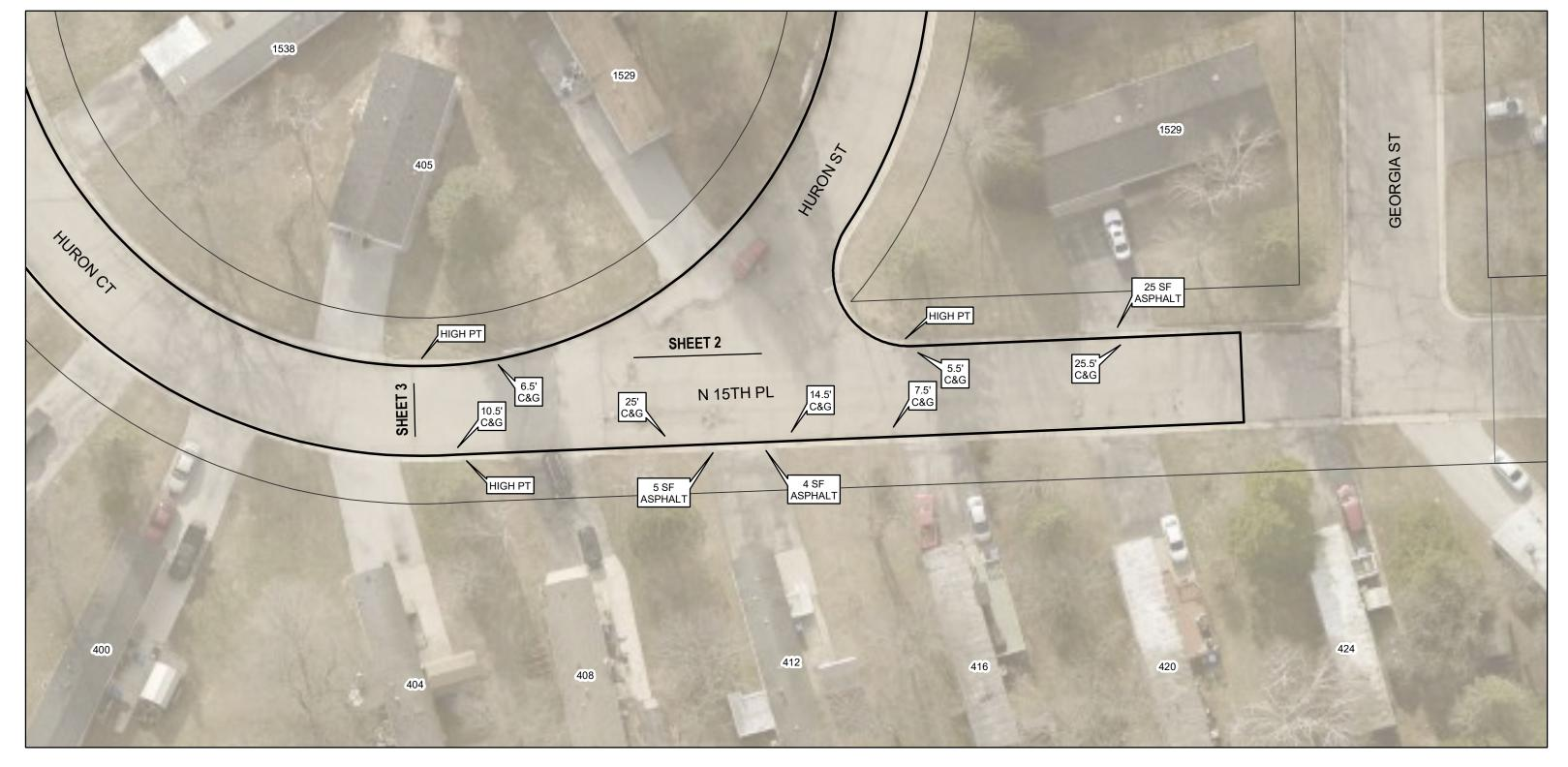




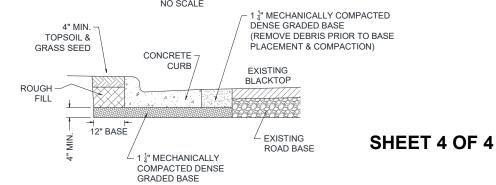
## DETAIL

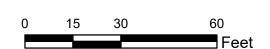




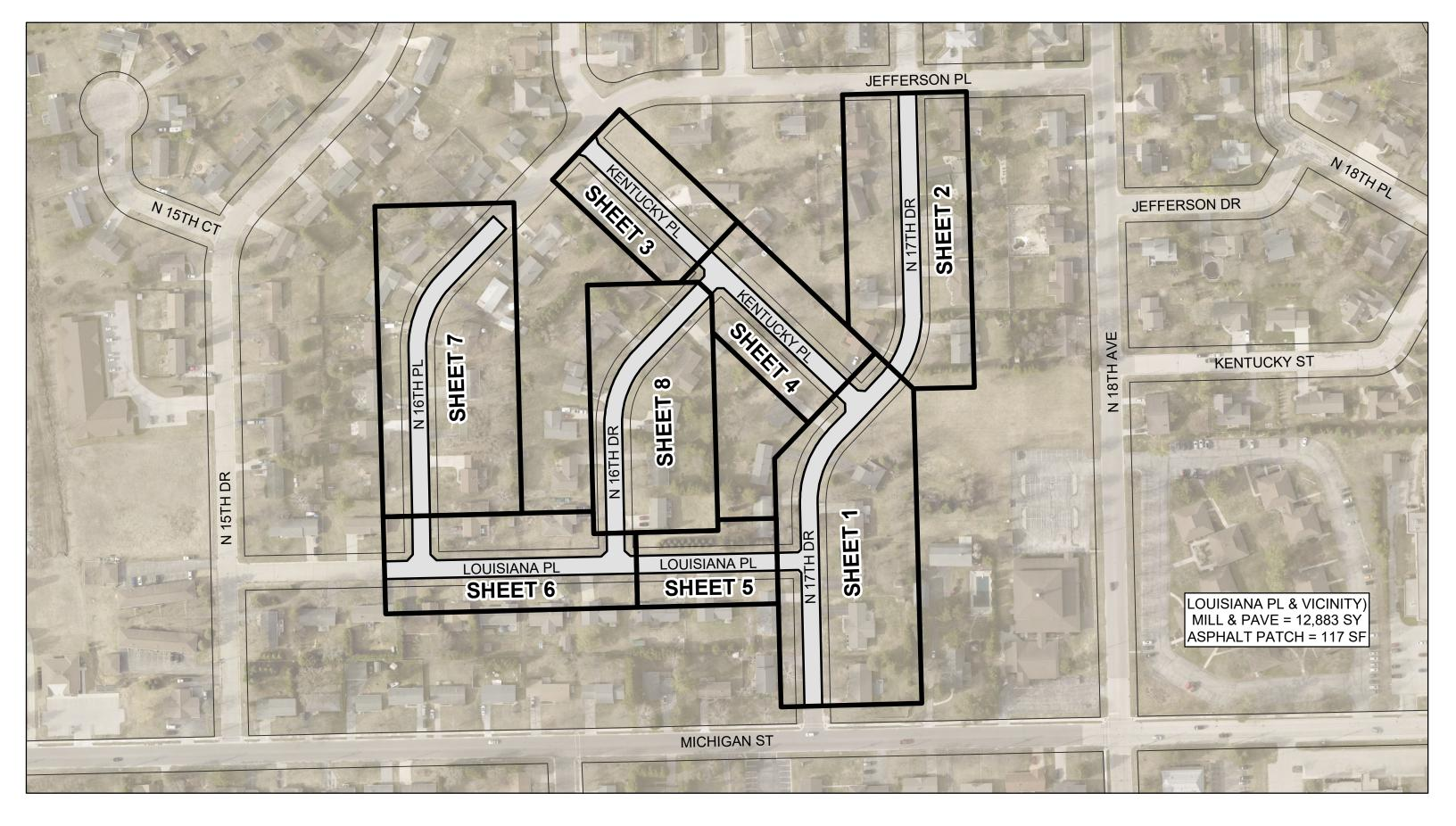



## DETAIL CURB LAWN & ROAD BASE RESTORATION NO SCALE





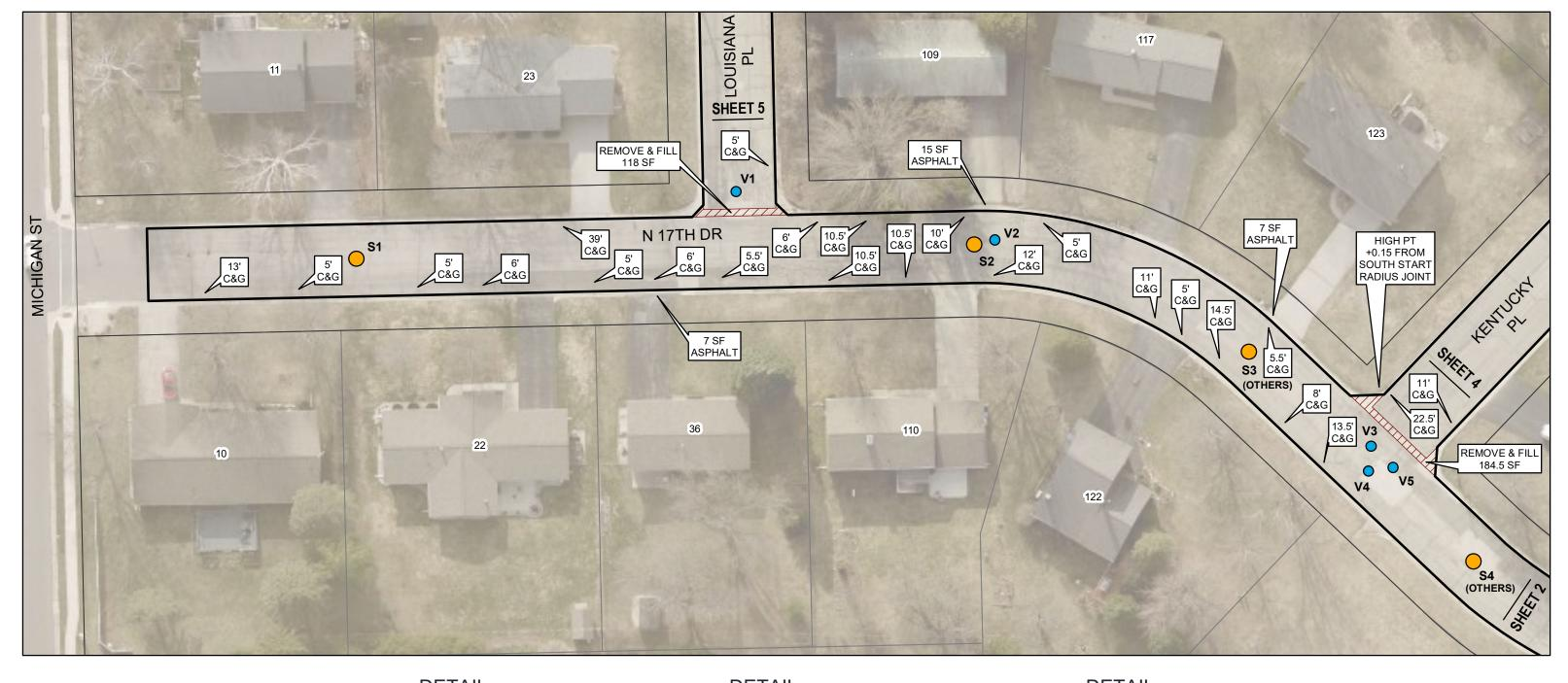


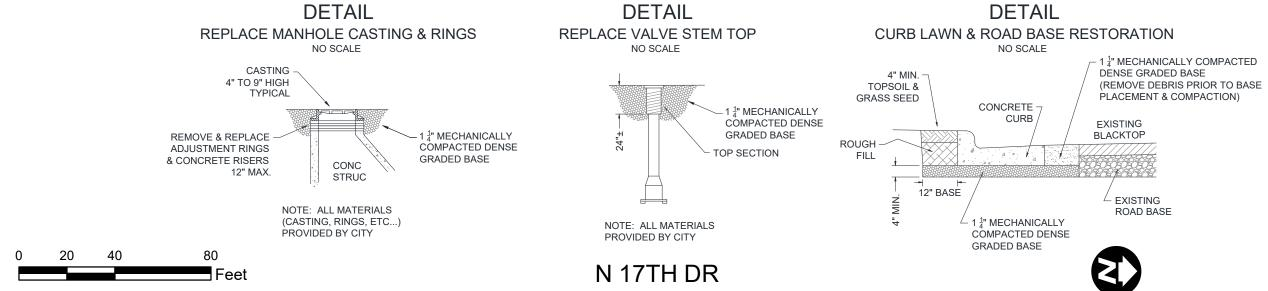




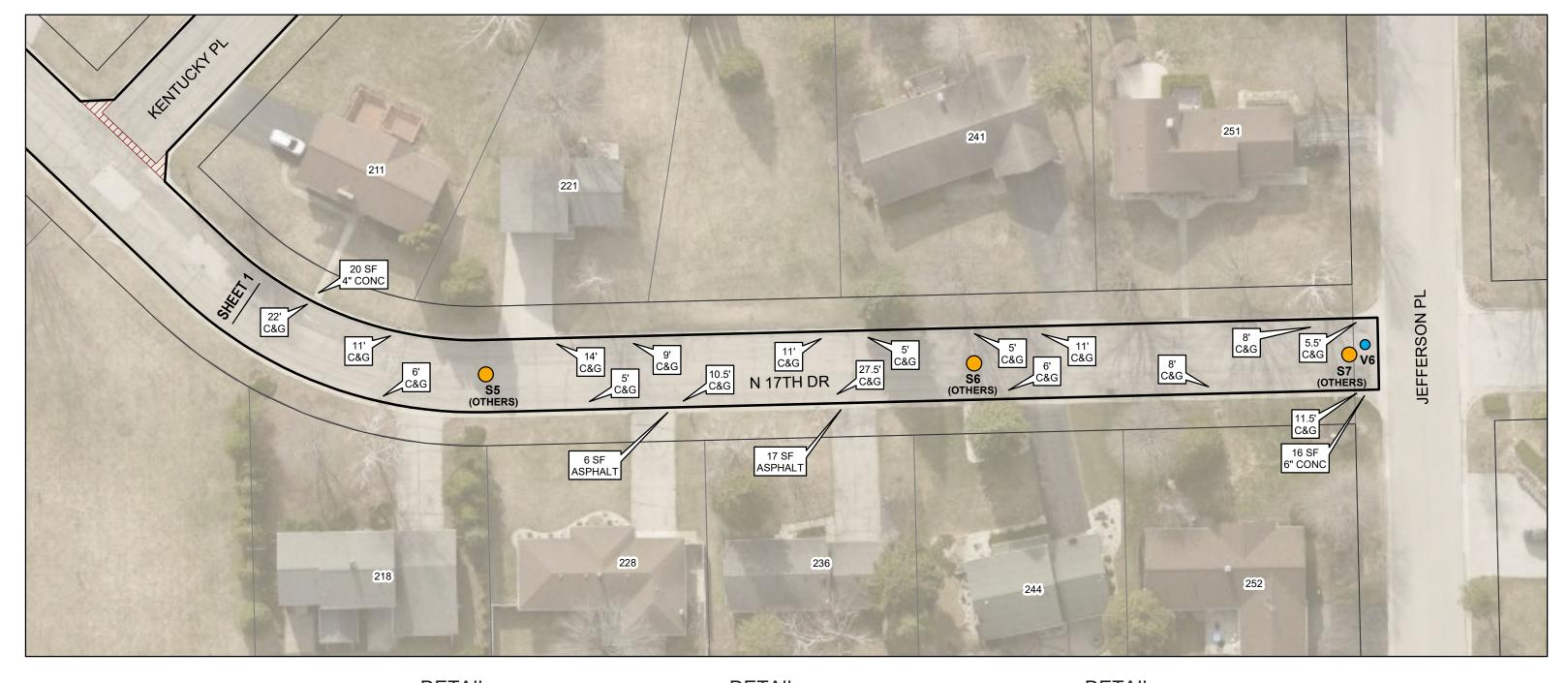


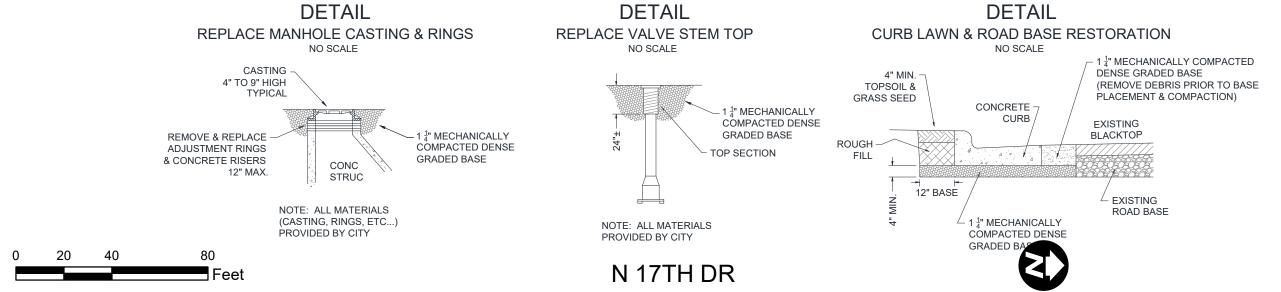




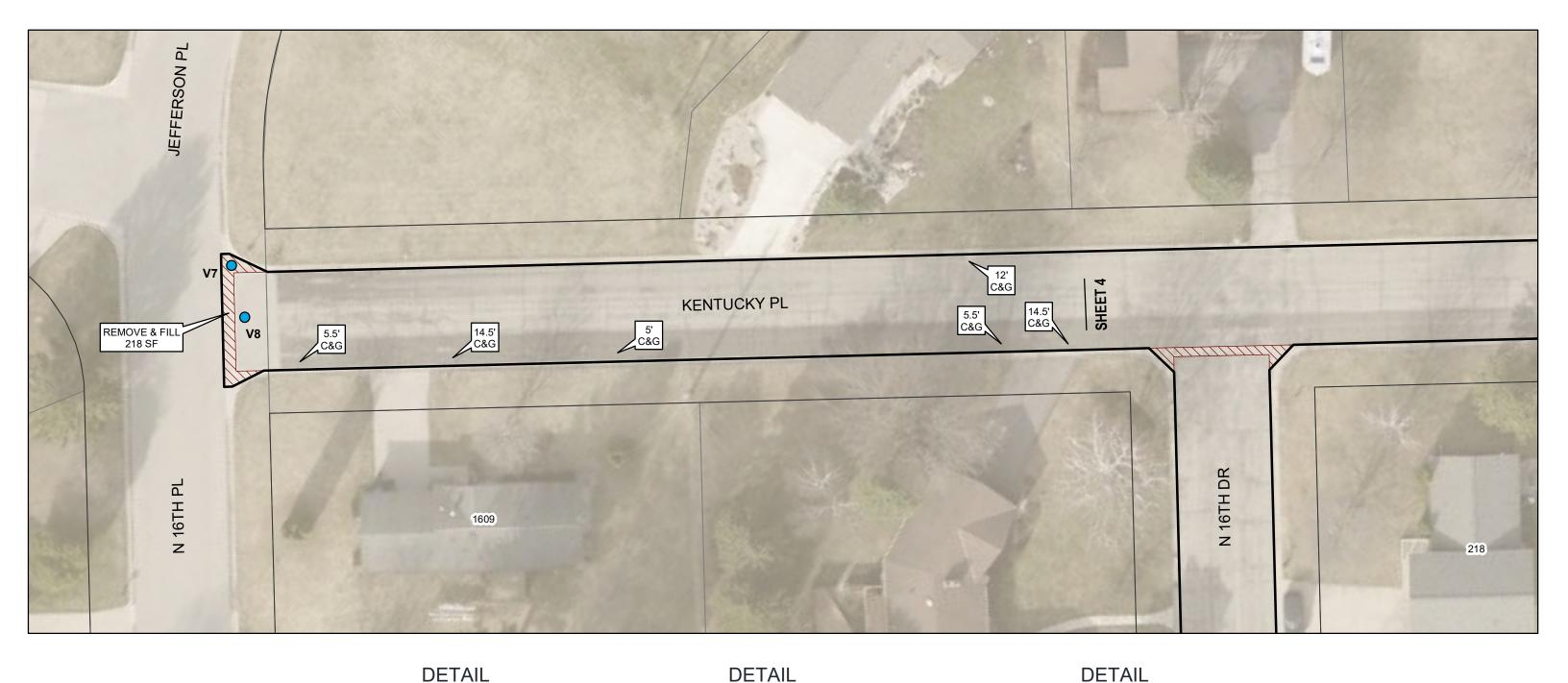


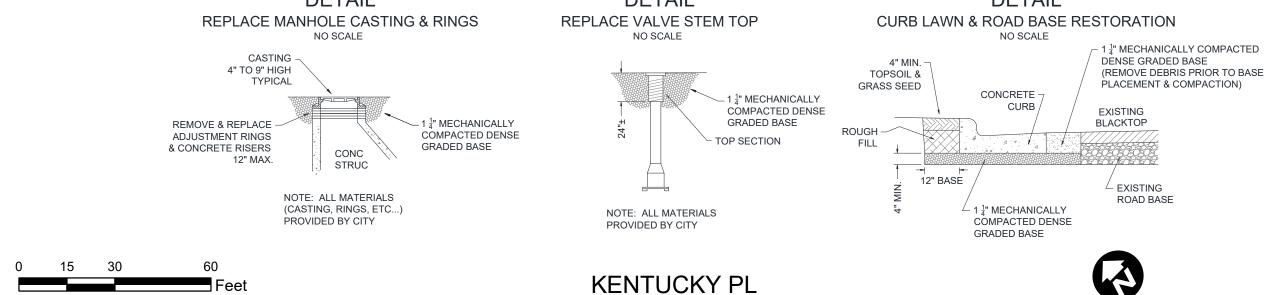
SHEET 1 OF 8



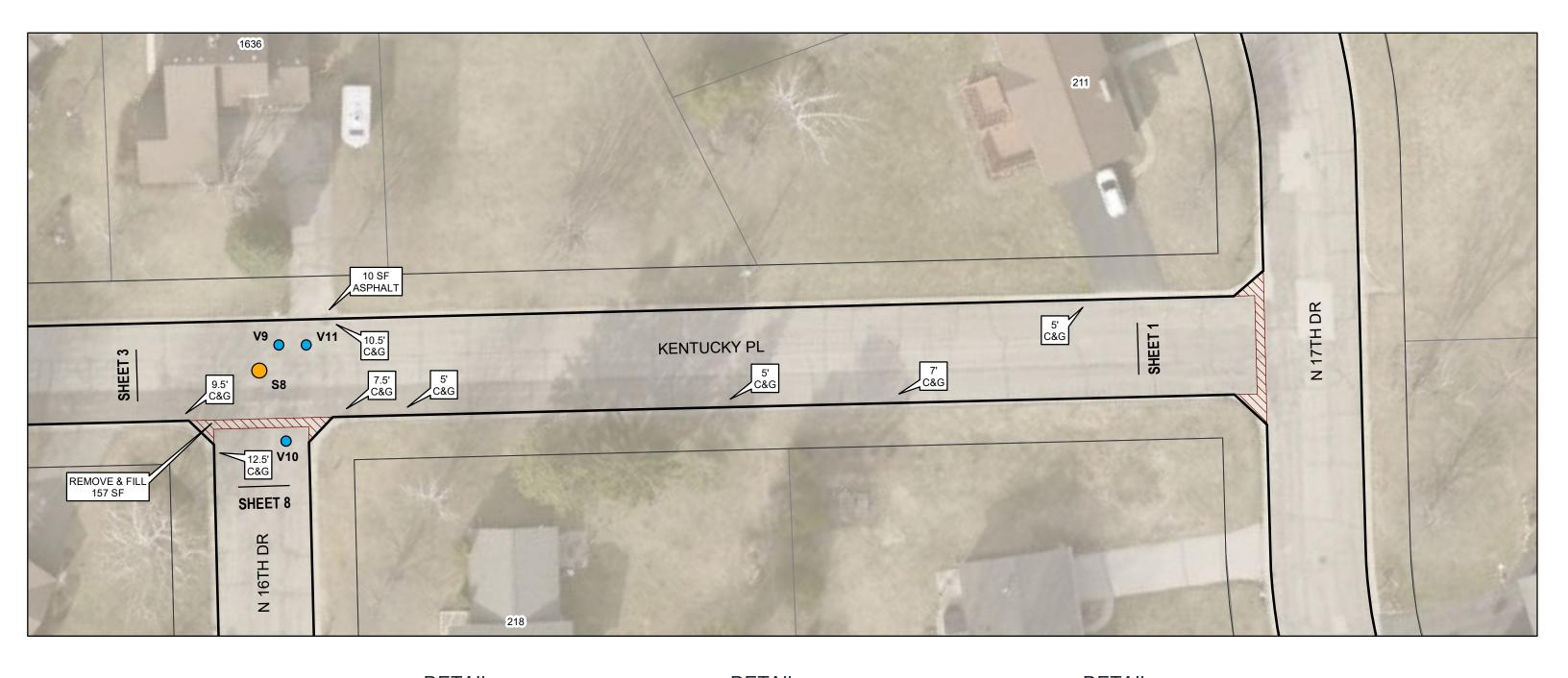


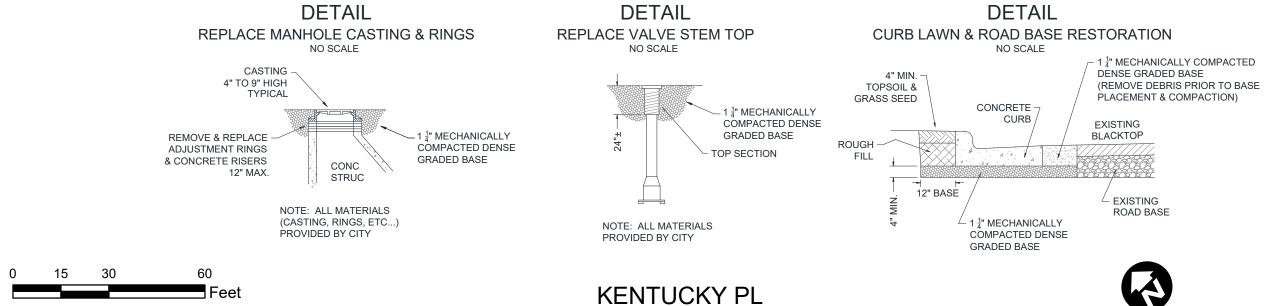
SHEET 2 OF 8



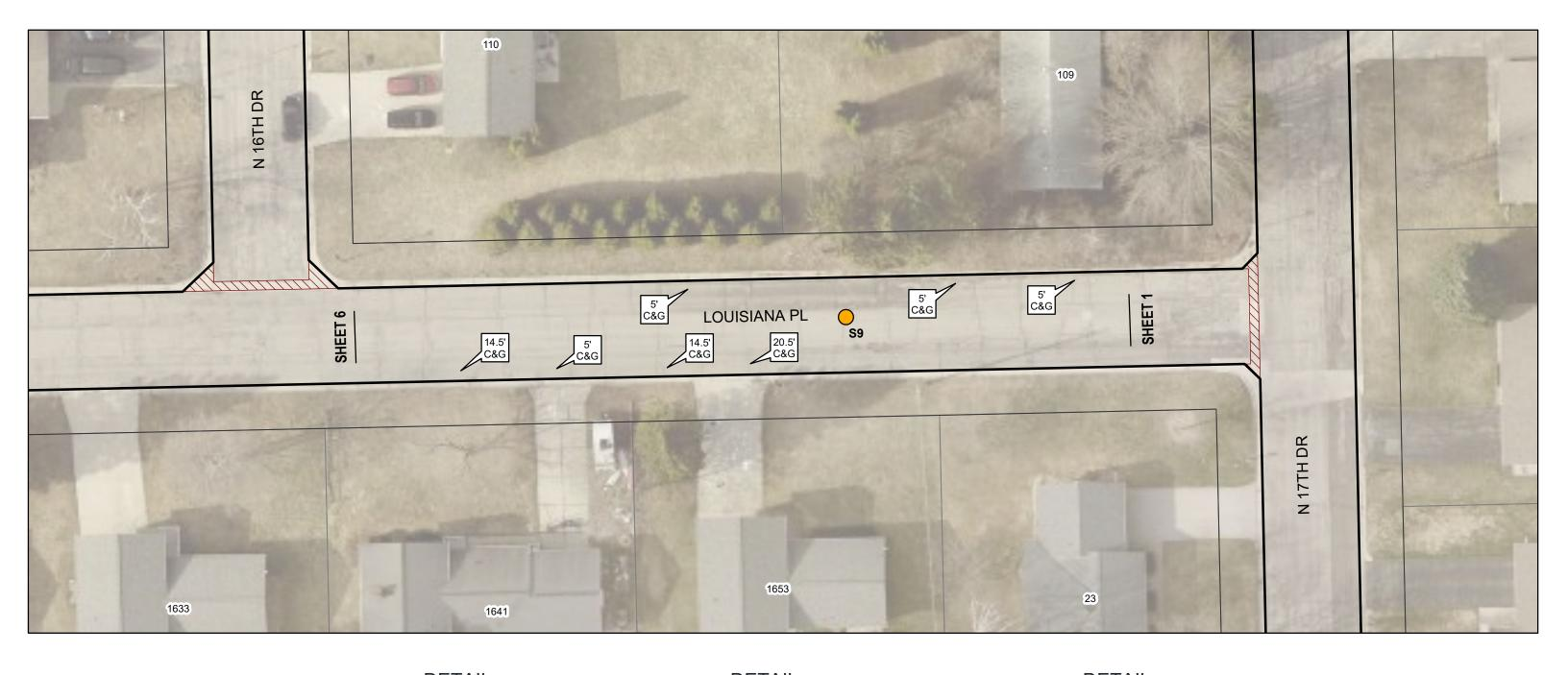


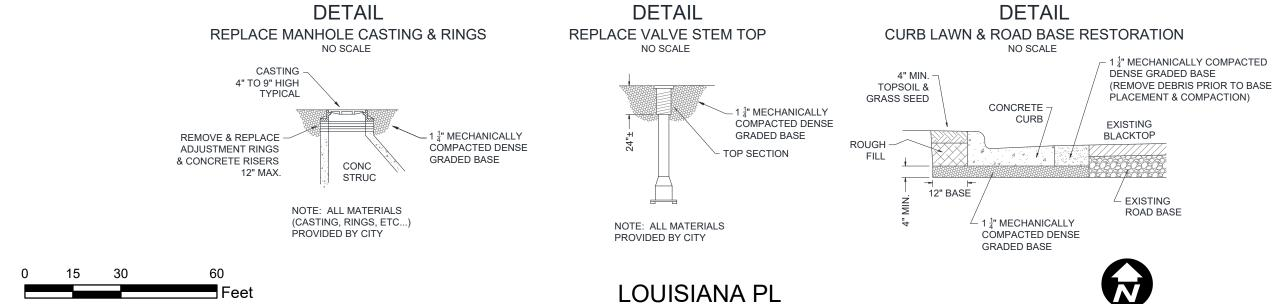
SHEET 3 OF 8



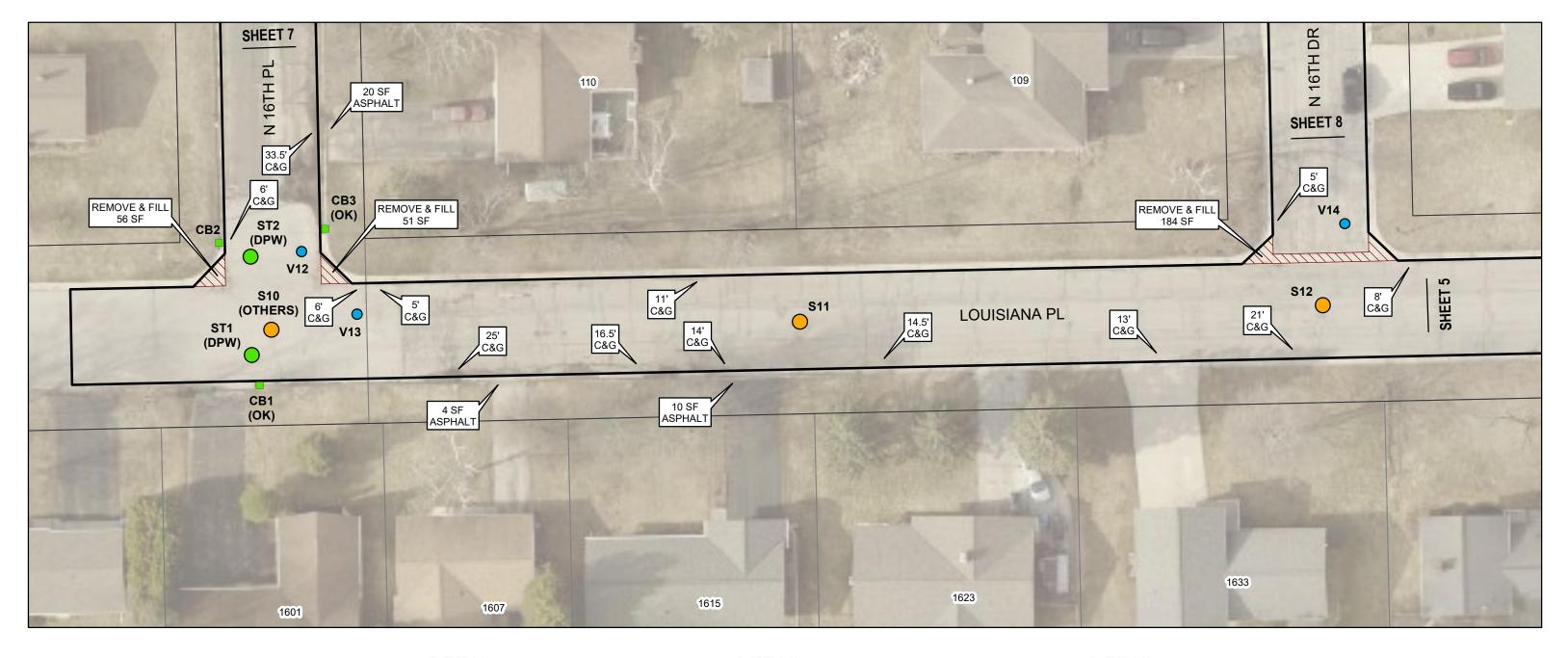


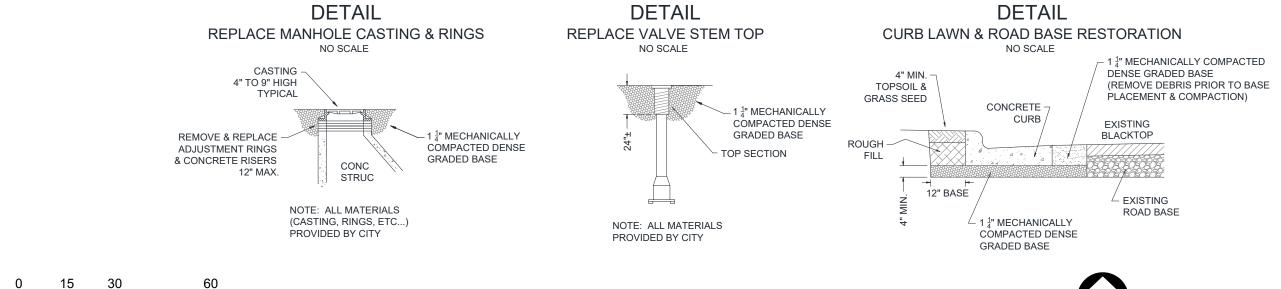
SHEET 4 OF 8





SHEET 5 OF 8

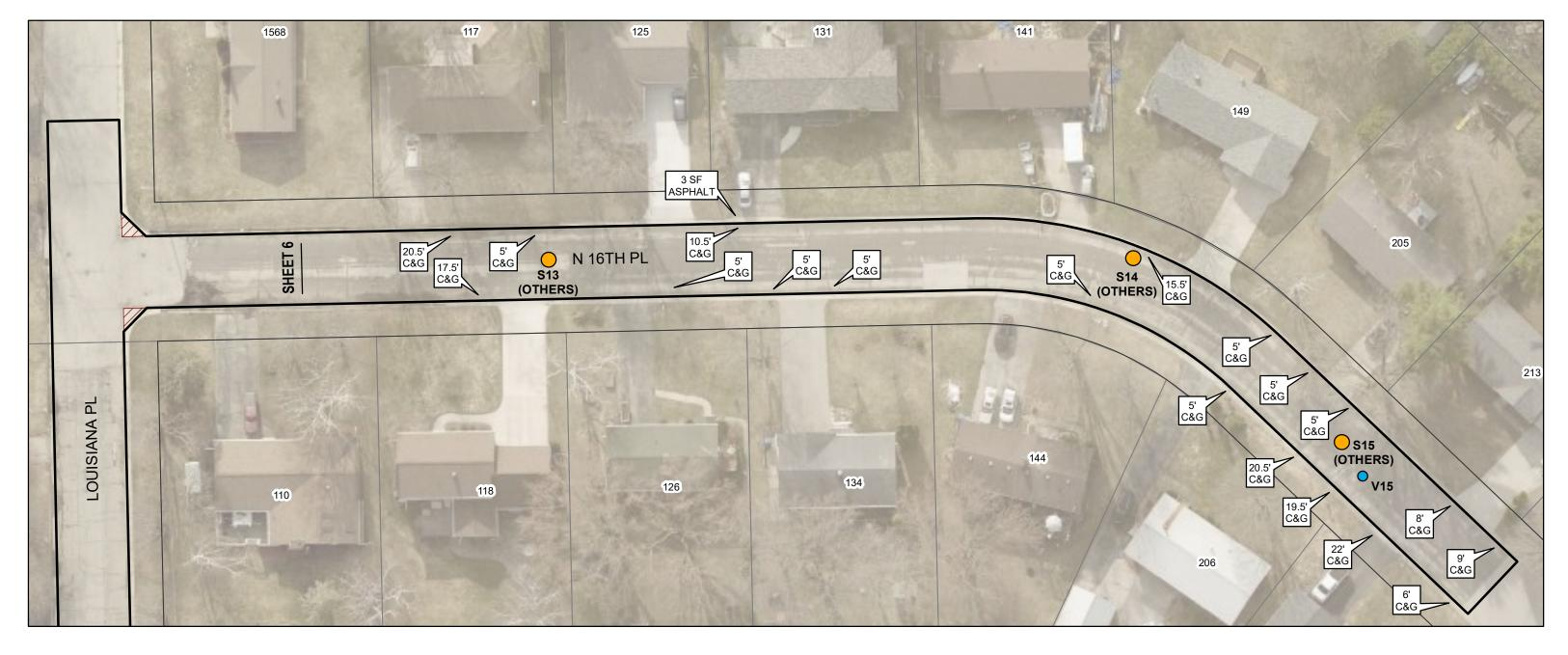


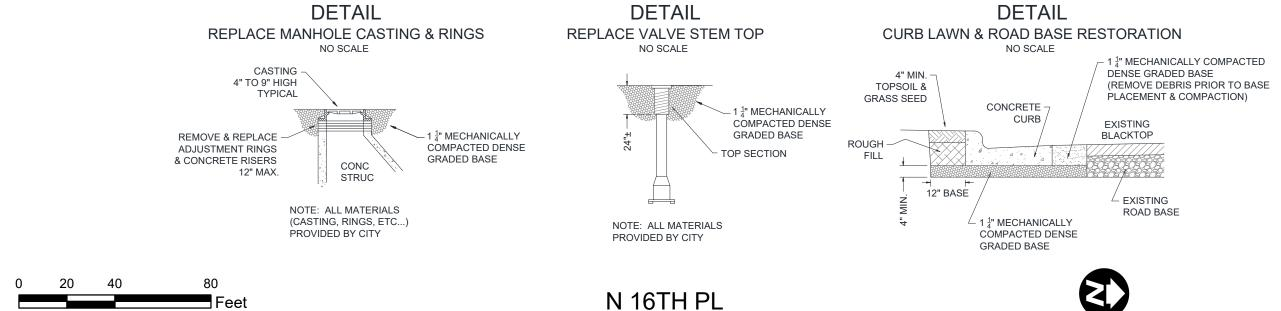


Feet

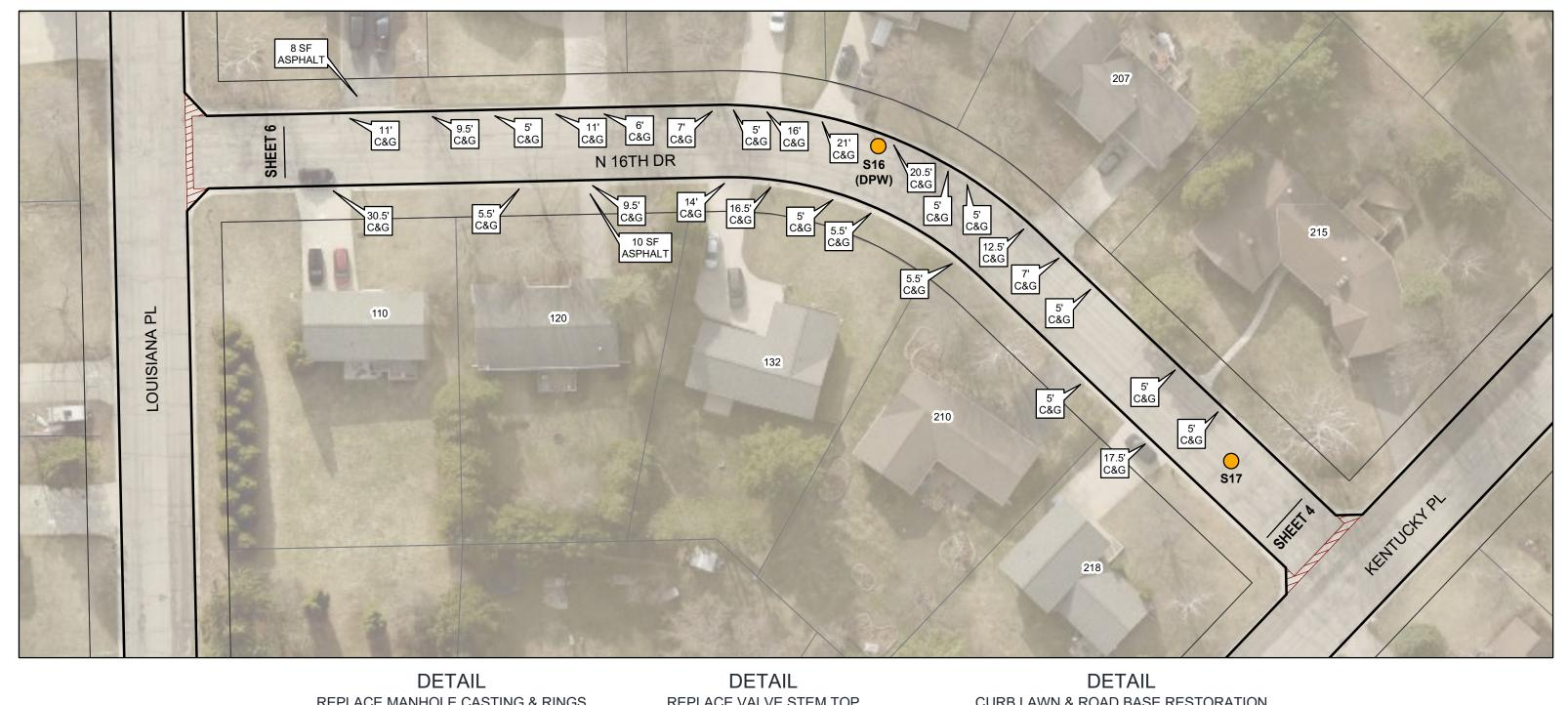
LOUISIANA PL

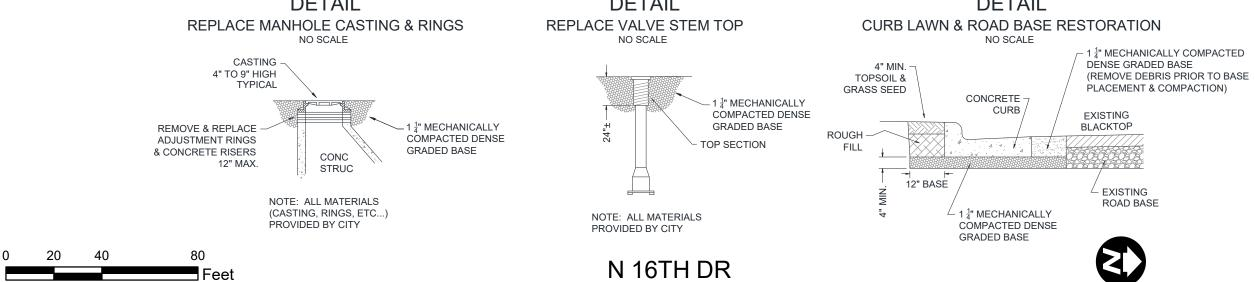
SHEET 6 OF 8



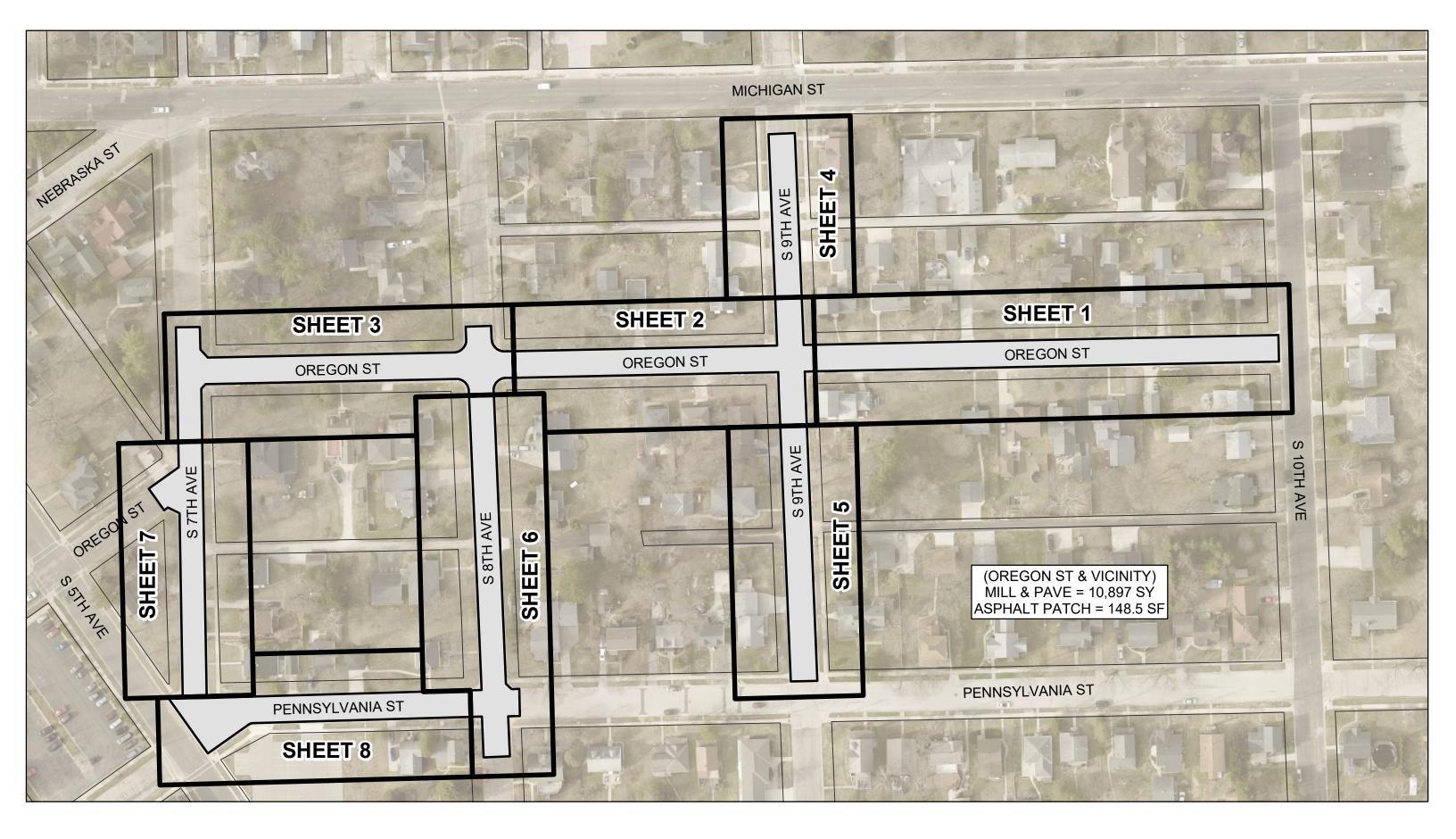


SHEET 7 OF 8





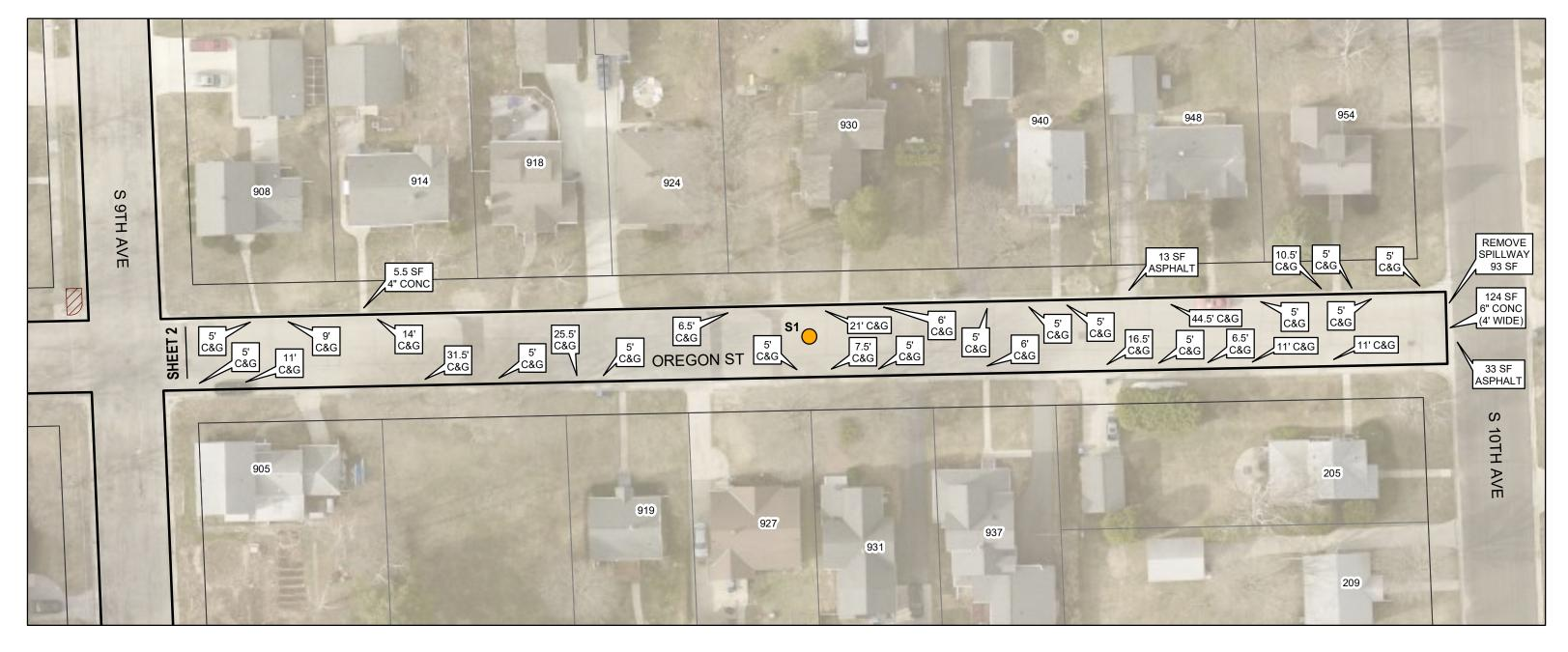
SHEET 8 OF 8

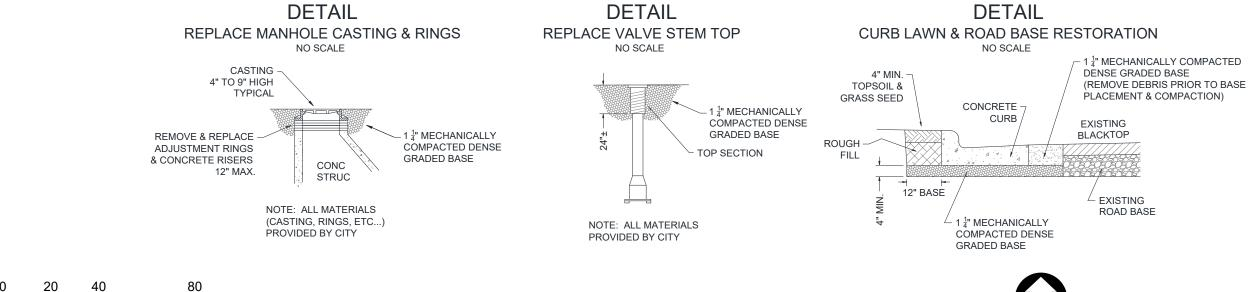


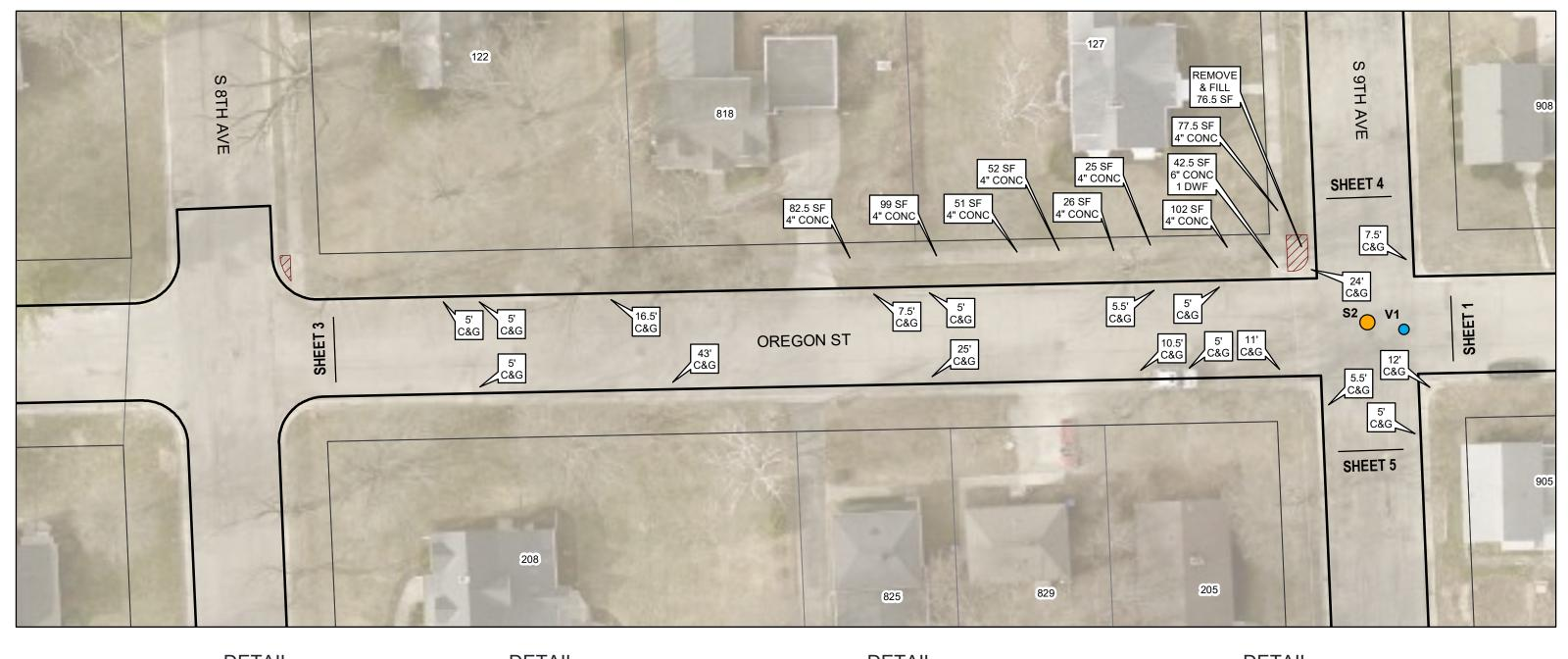


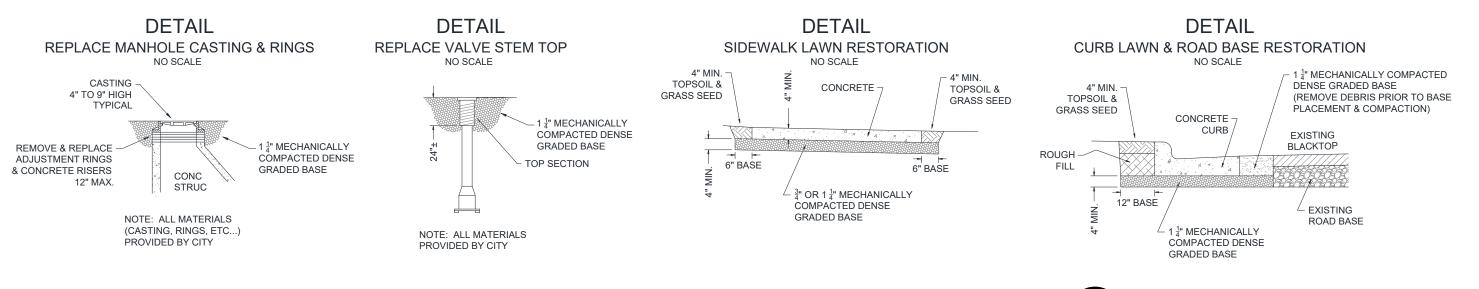












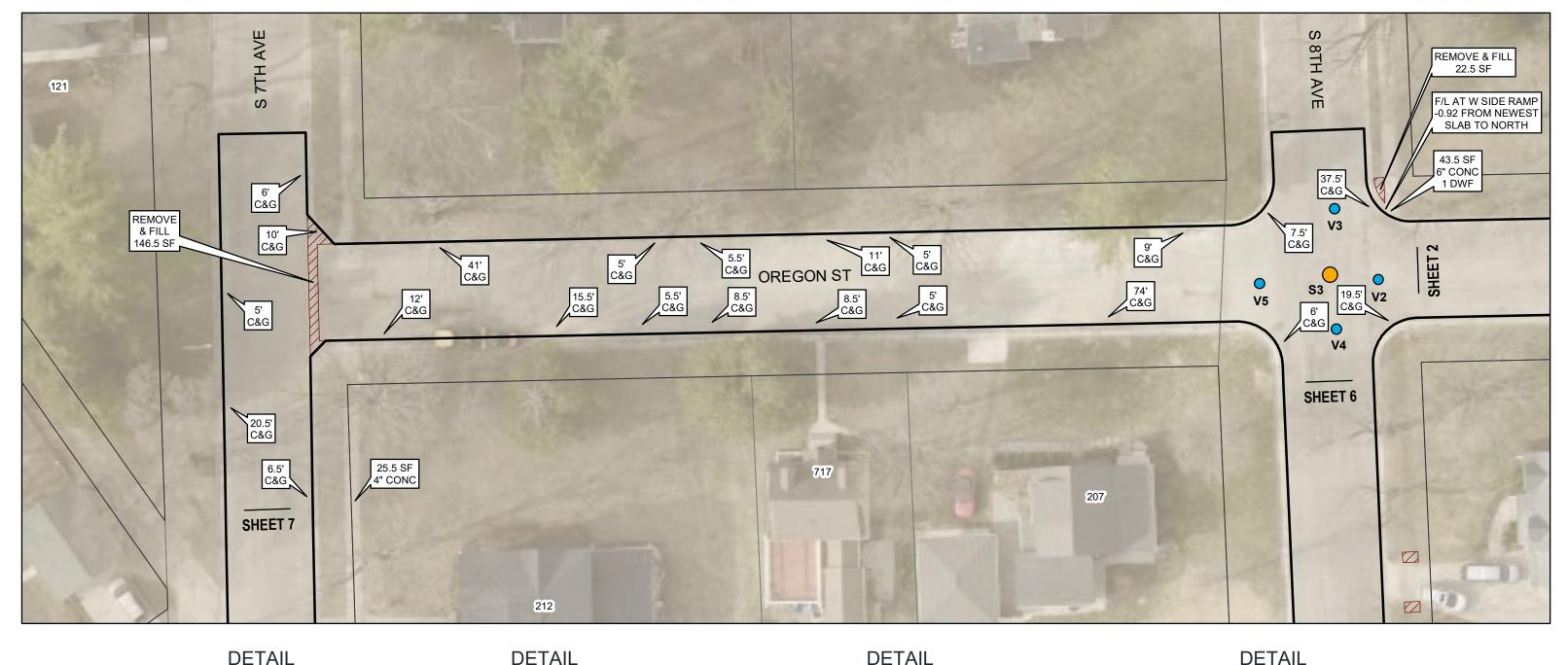
**OREGON ST** 

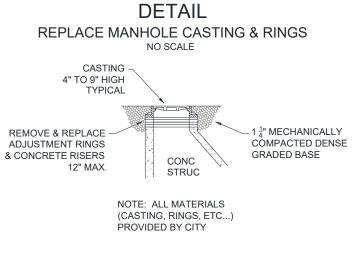
SHEET 2 OF 8

30

15

60

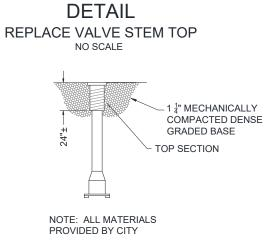


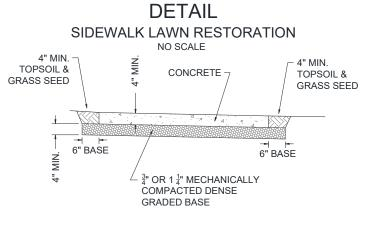


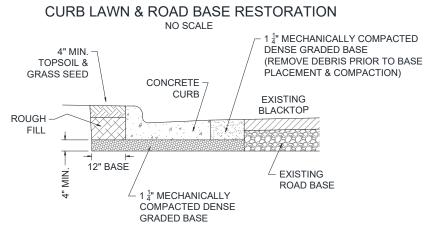
Feet

30

15

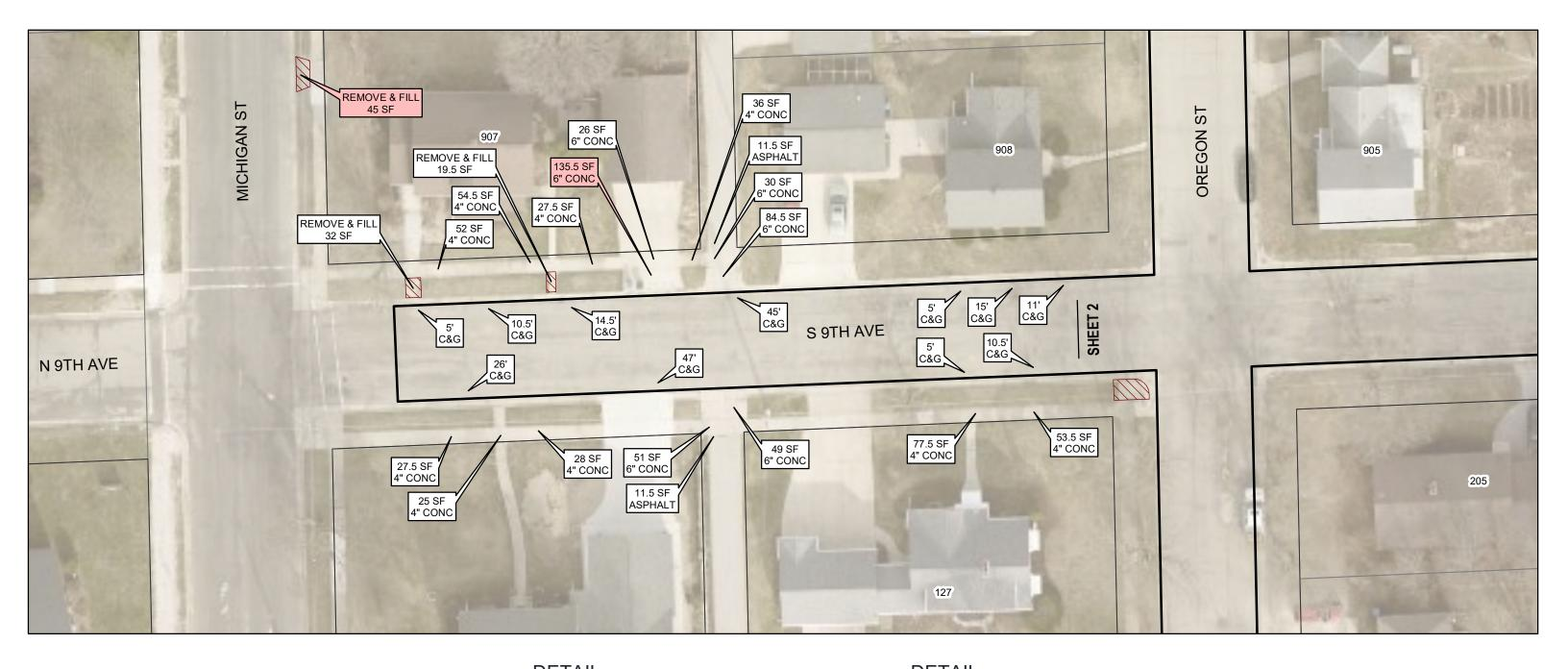


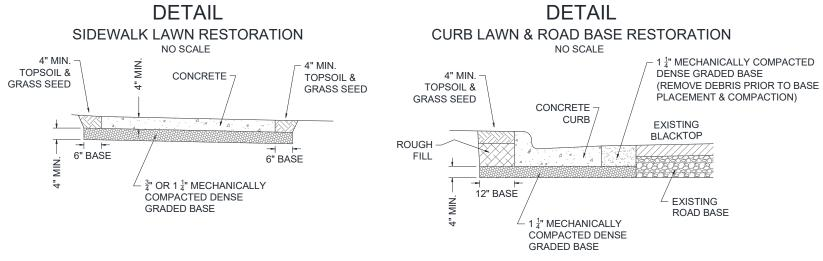




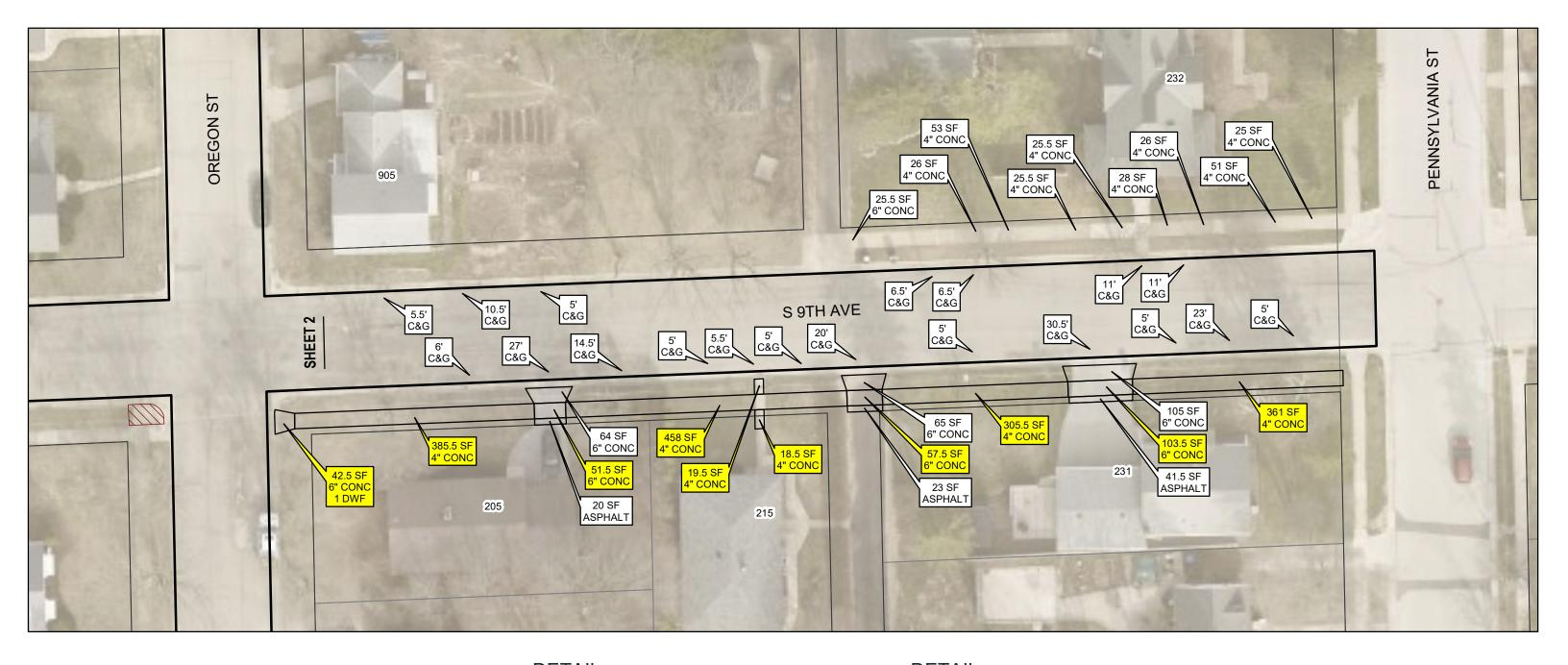


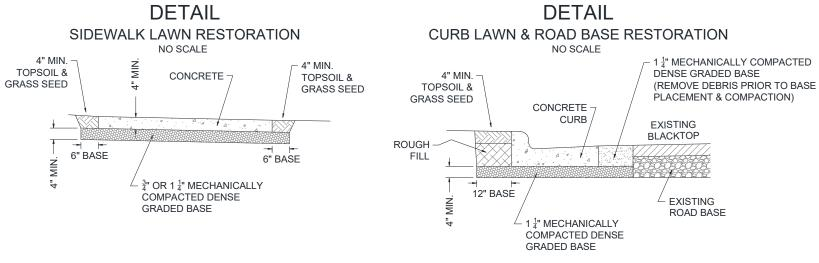
OREGON ST





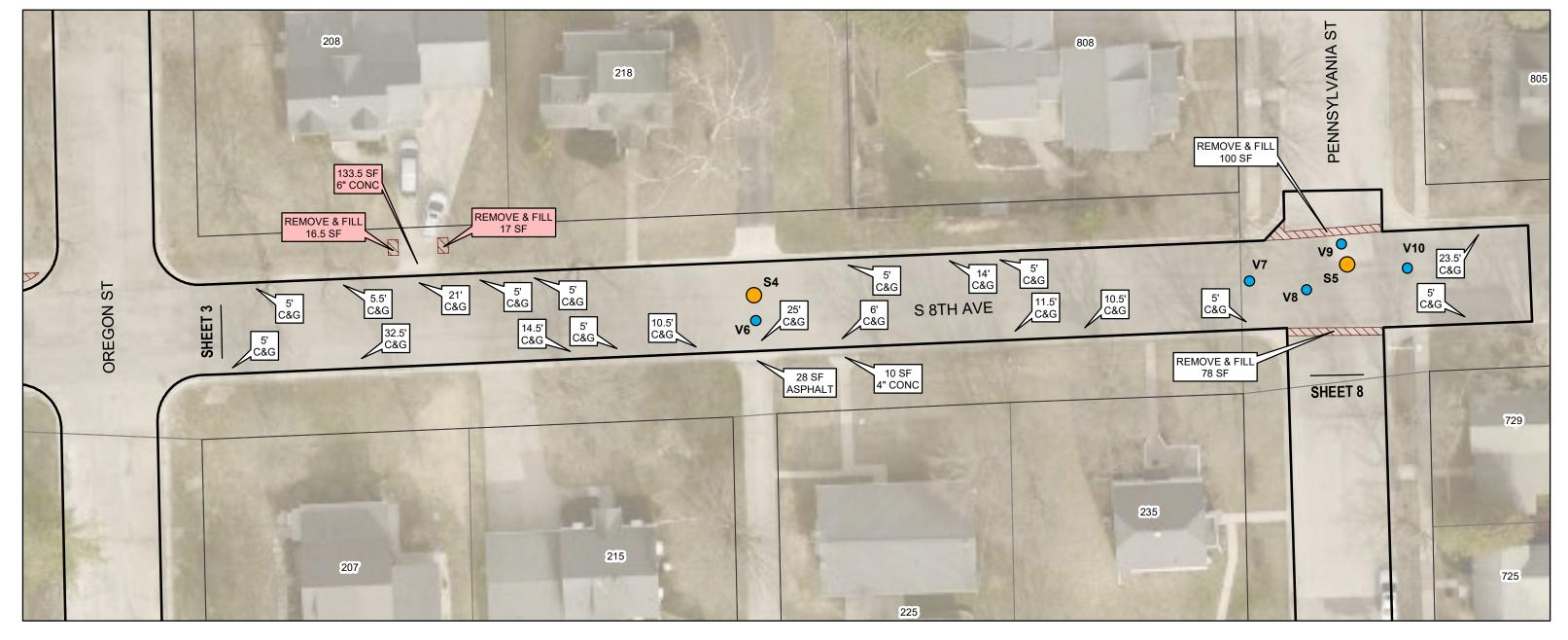


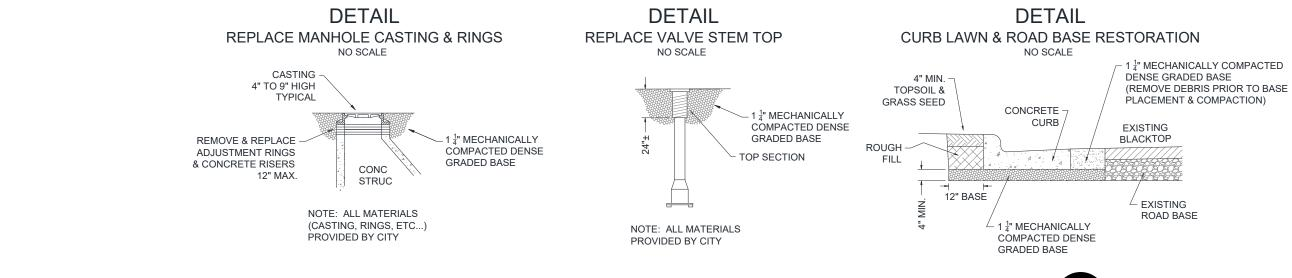




30

60





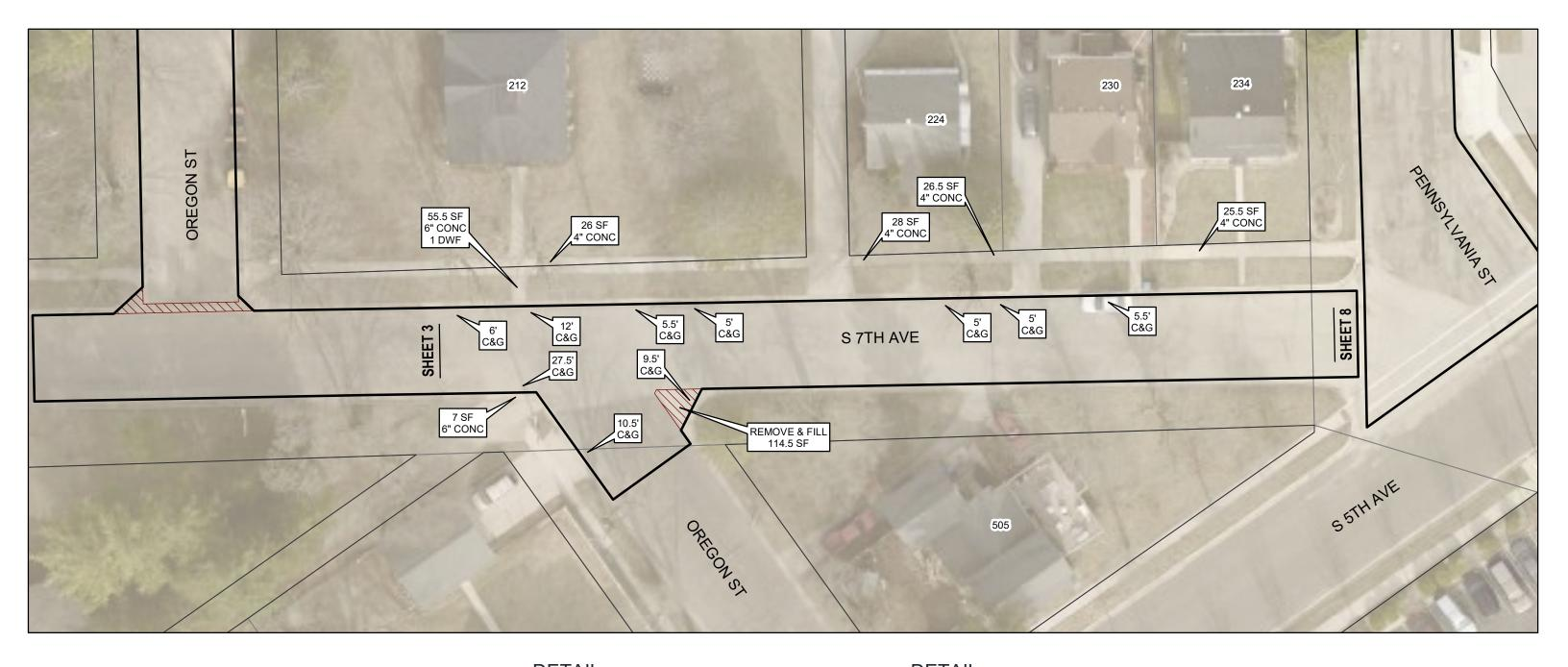
S 8TH AVE

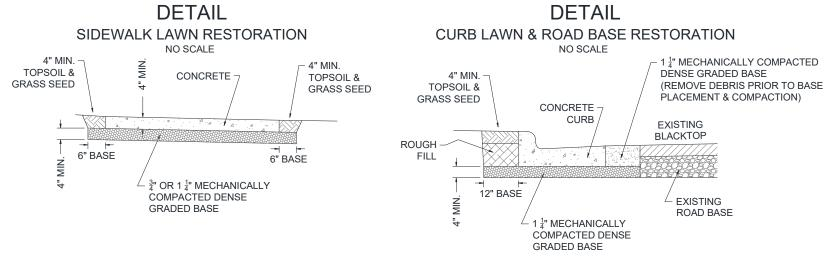
SHEET 6 OF 8

15

30

60

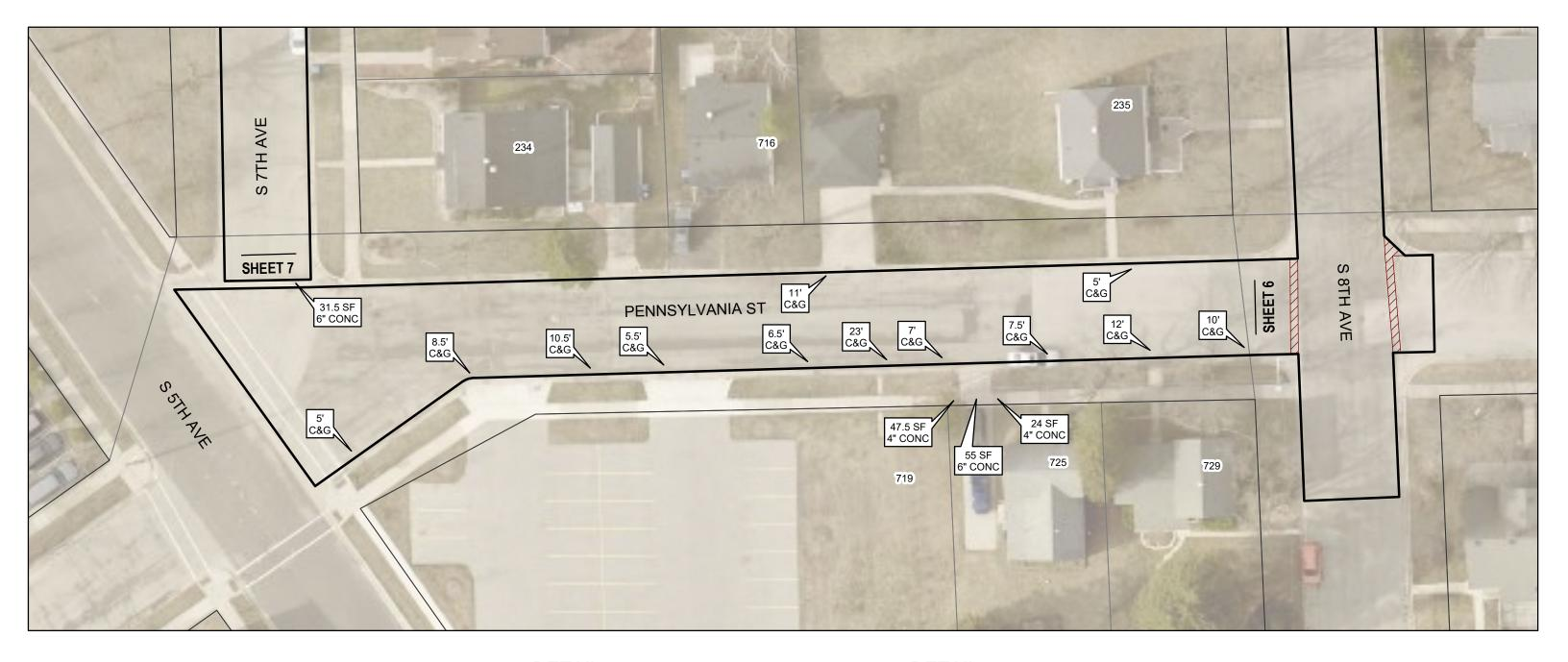


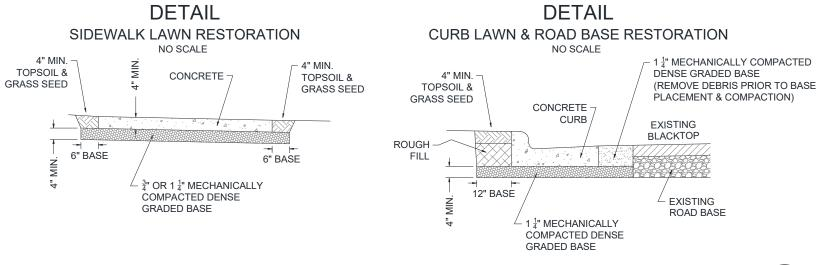


Feet

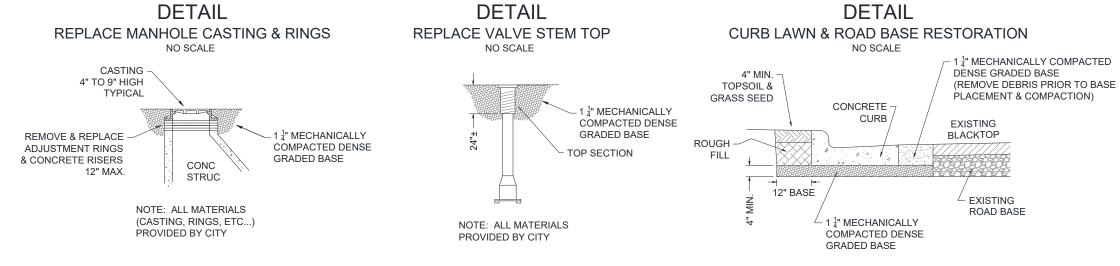
15

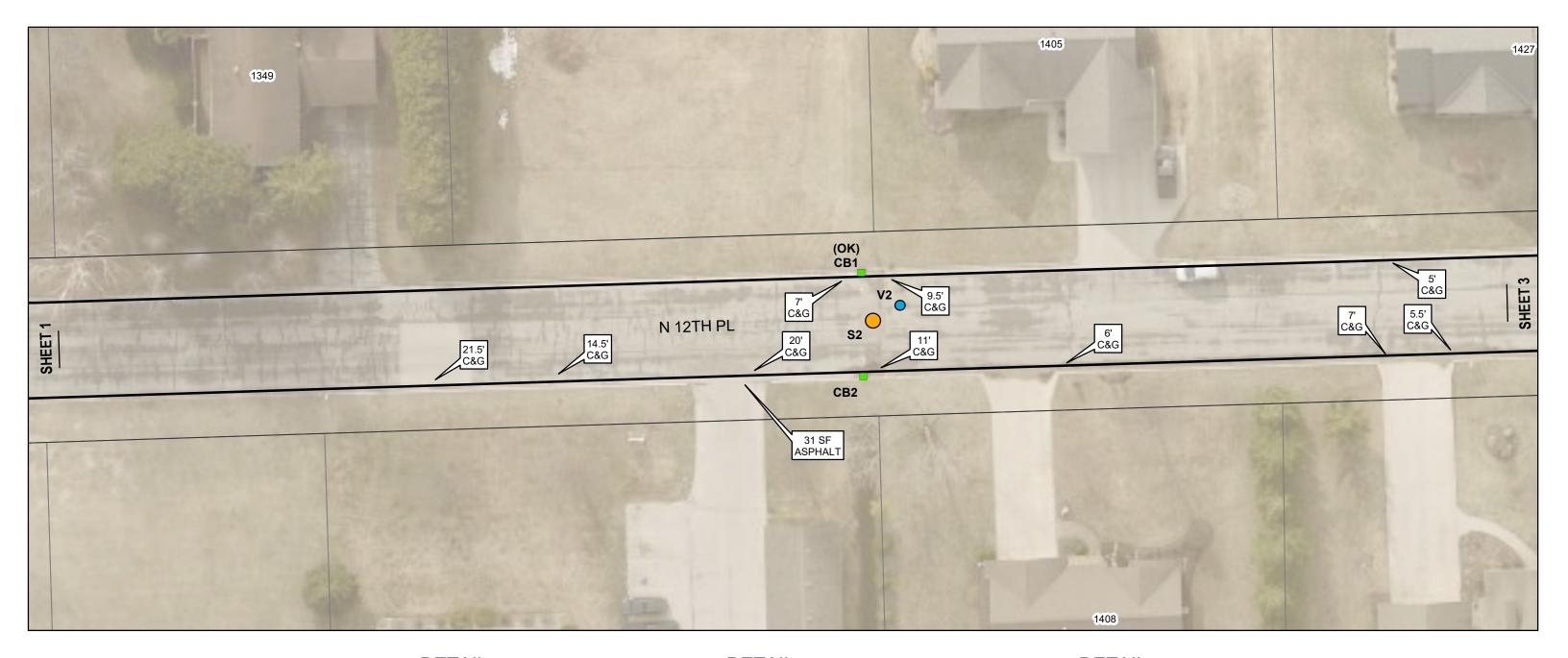
30

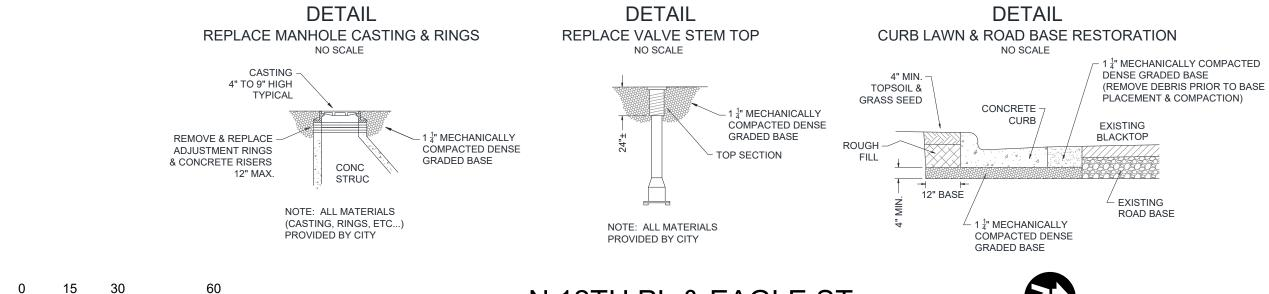


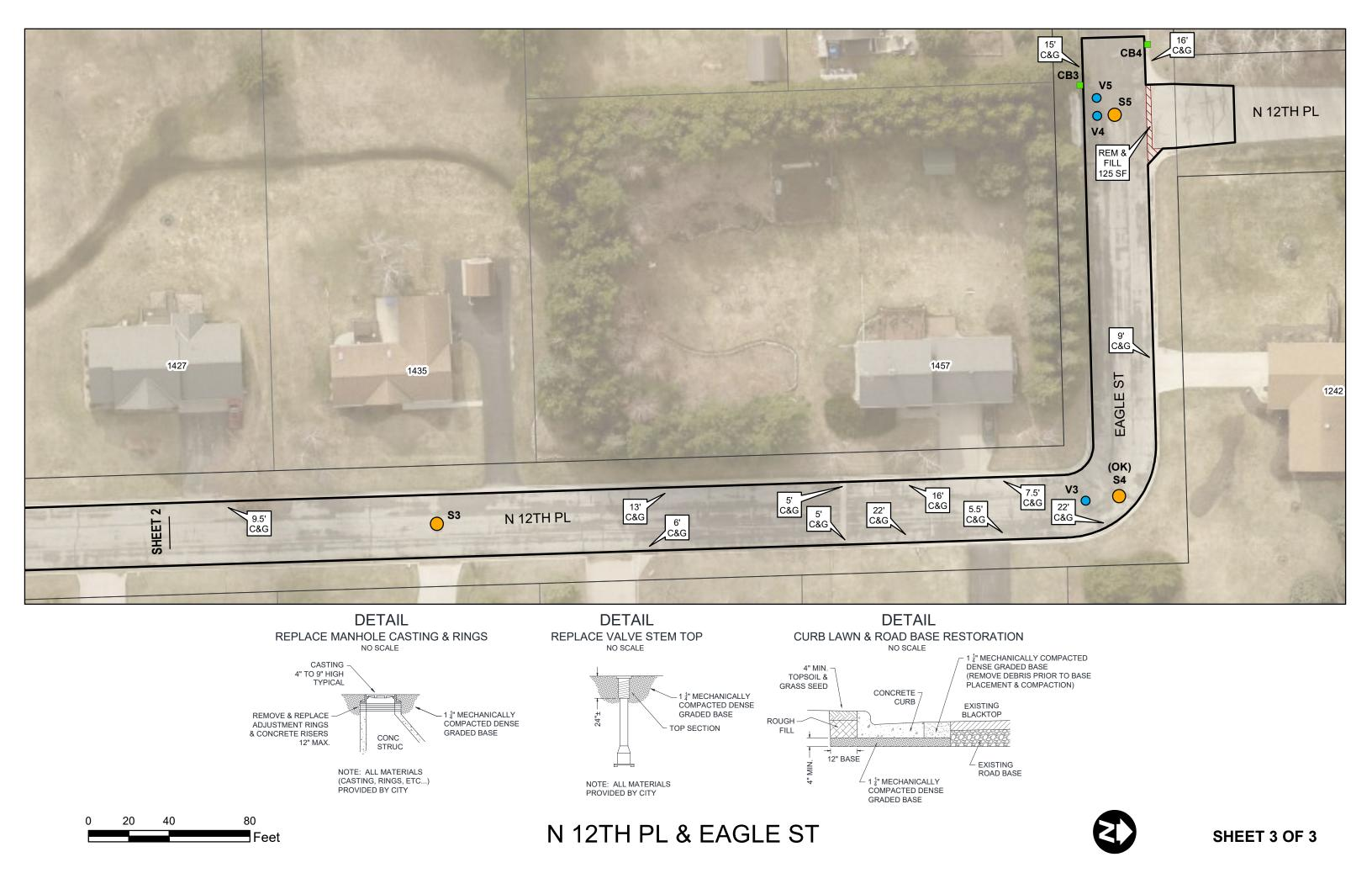


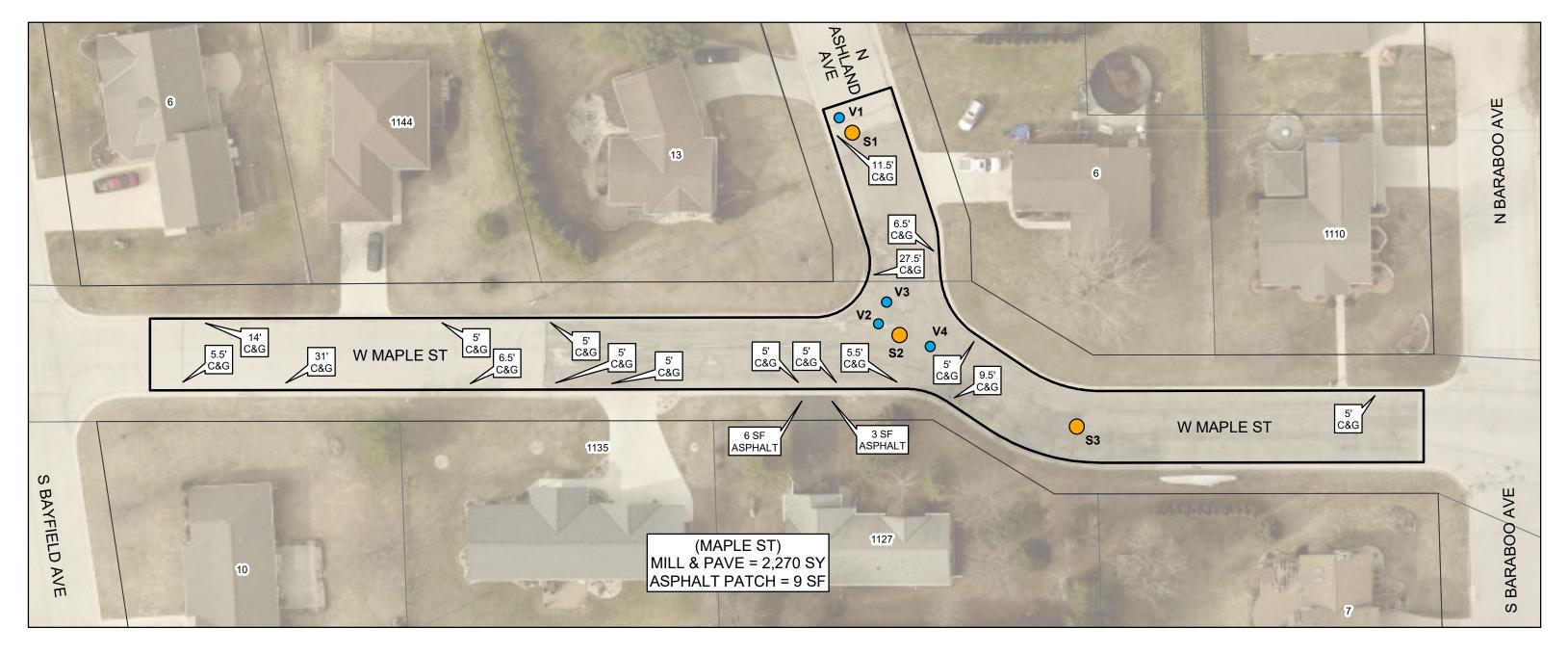


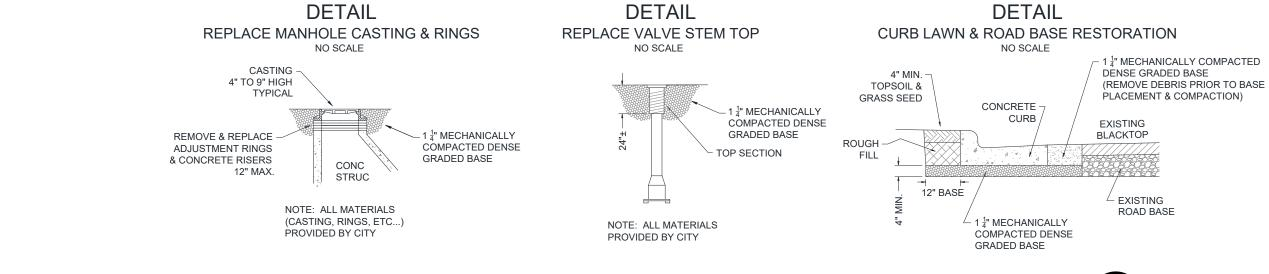








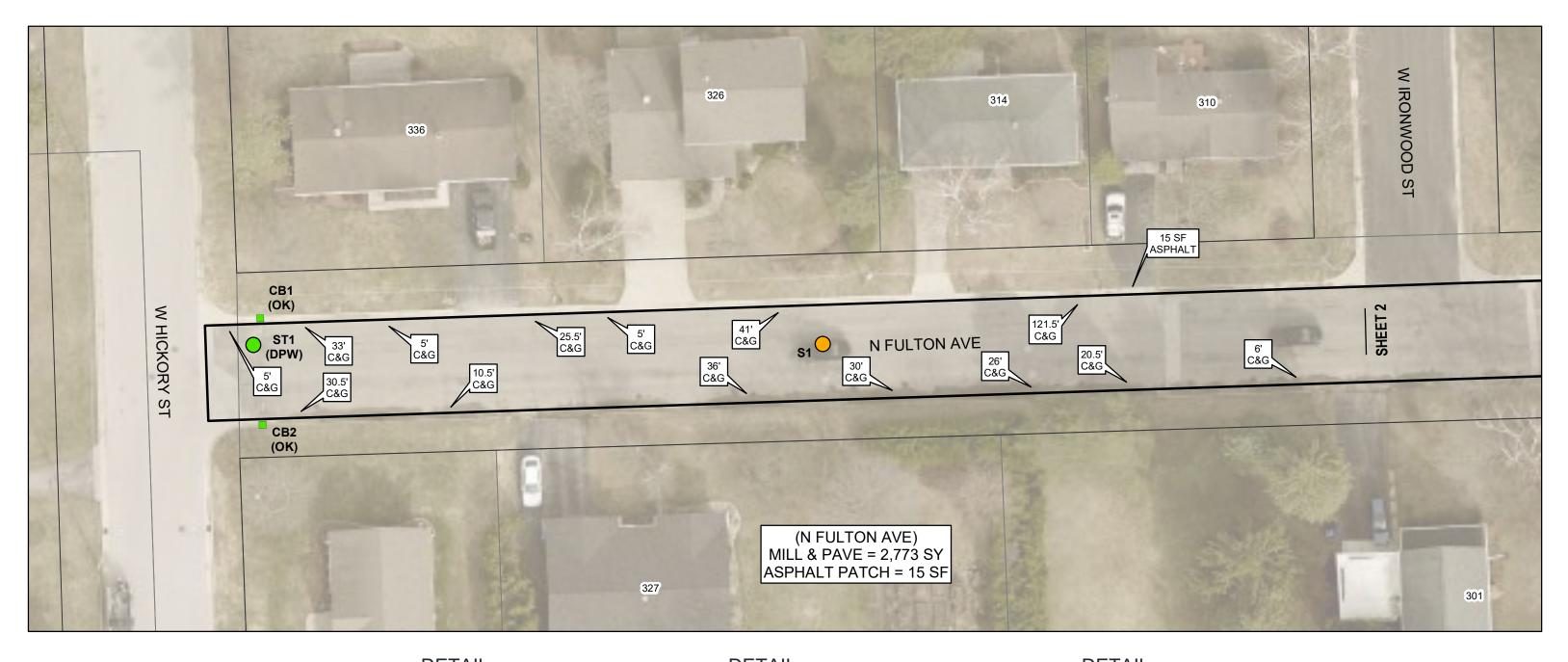


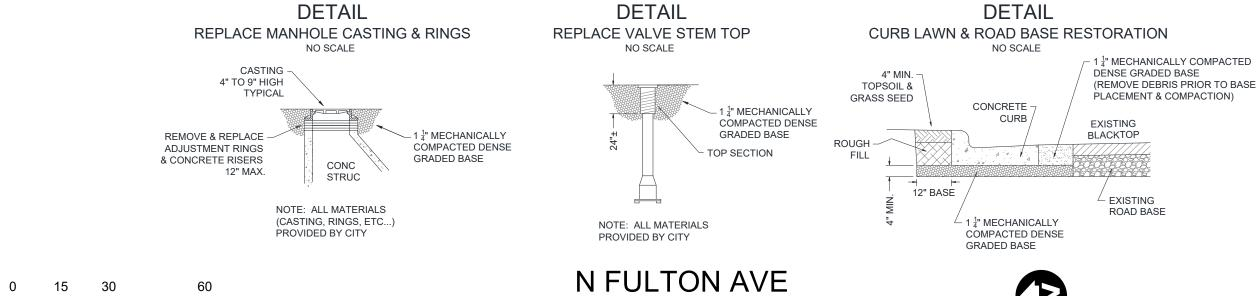


W MAPLE ST

SHEET 1 OF 1

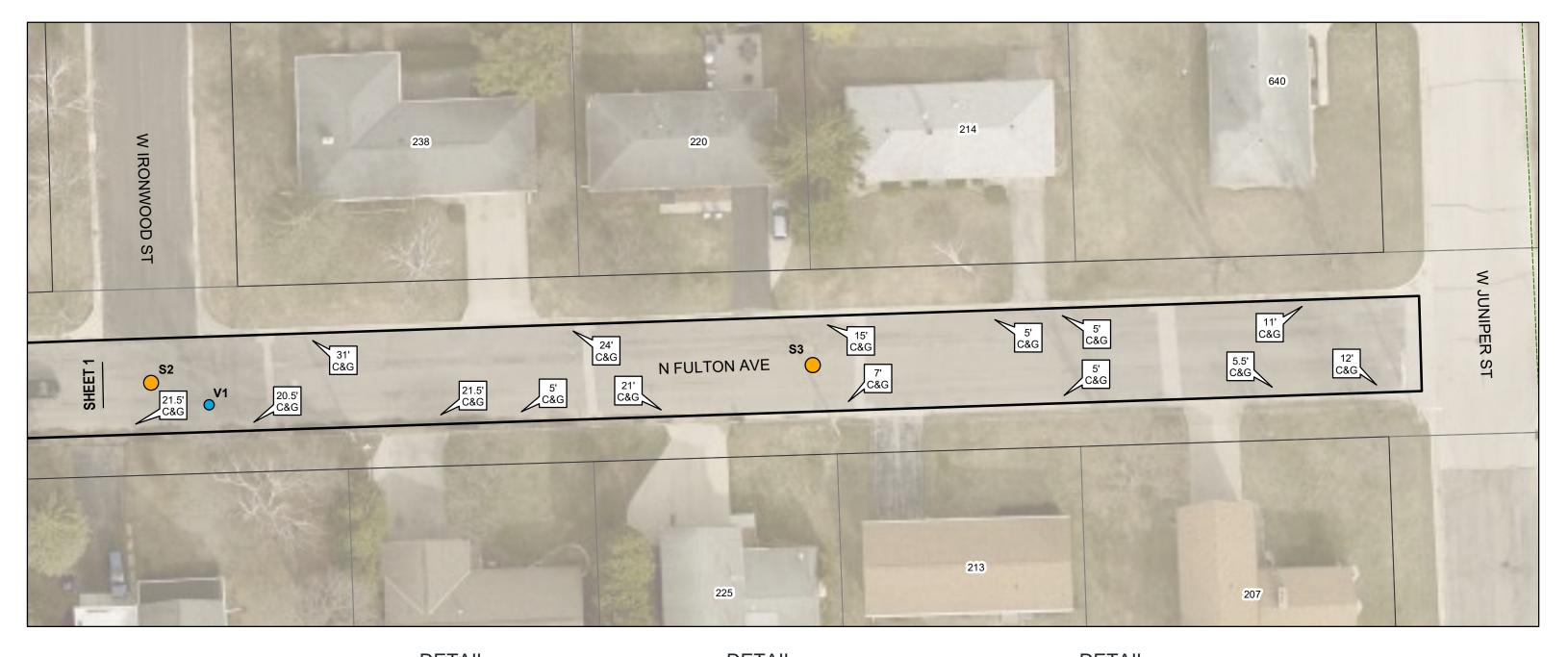
80 **∃** Feet

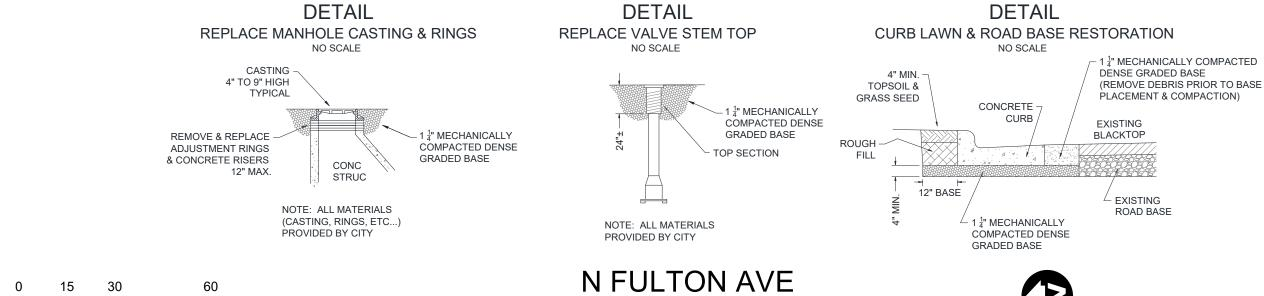




(W Hickory St to W Juniper St)

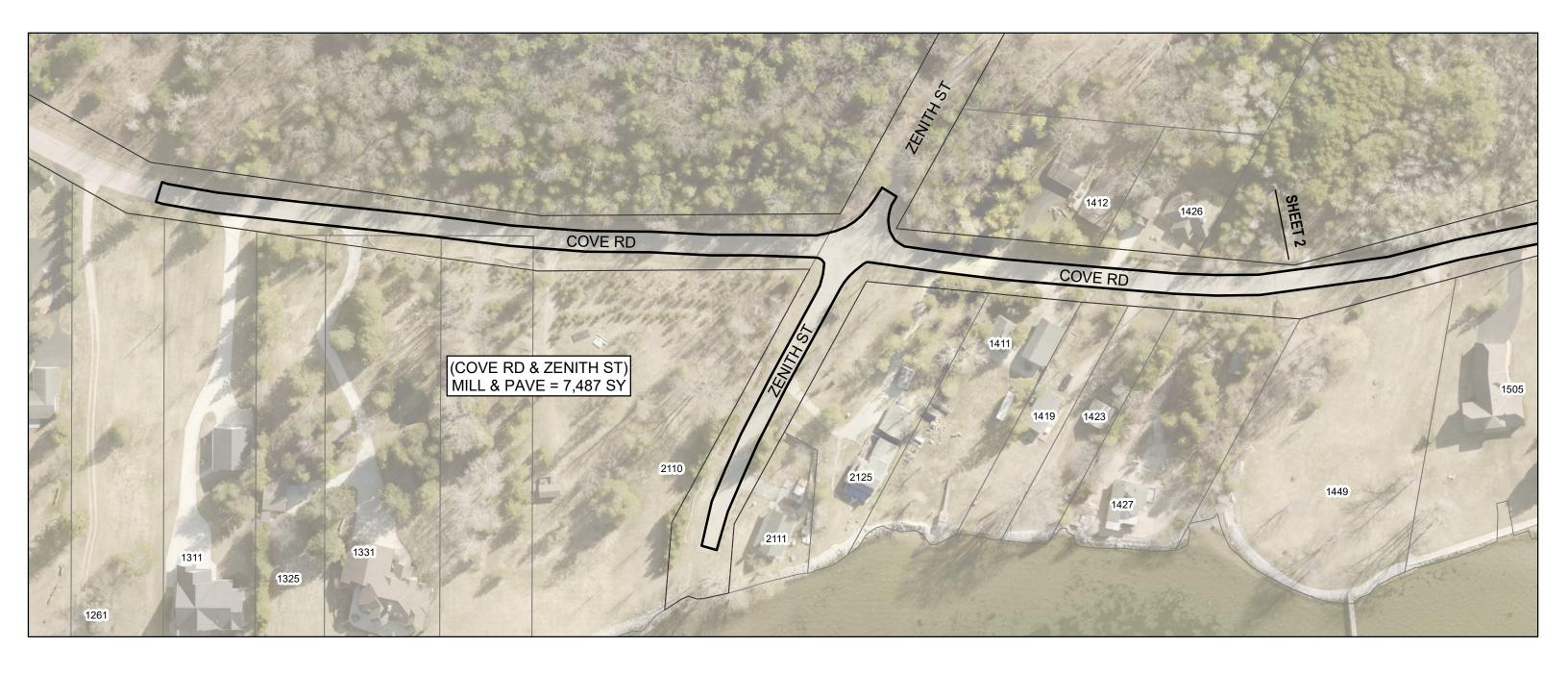
SHEET 1 OF 2





(W Hickory St to W Juniper St)

SHEET 2 OF 2

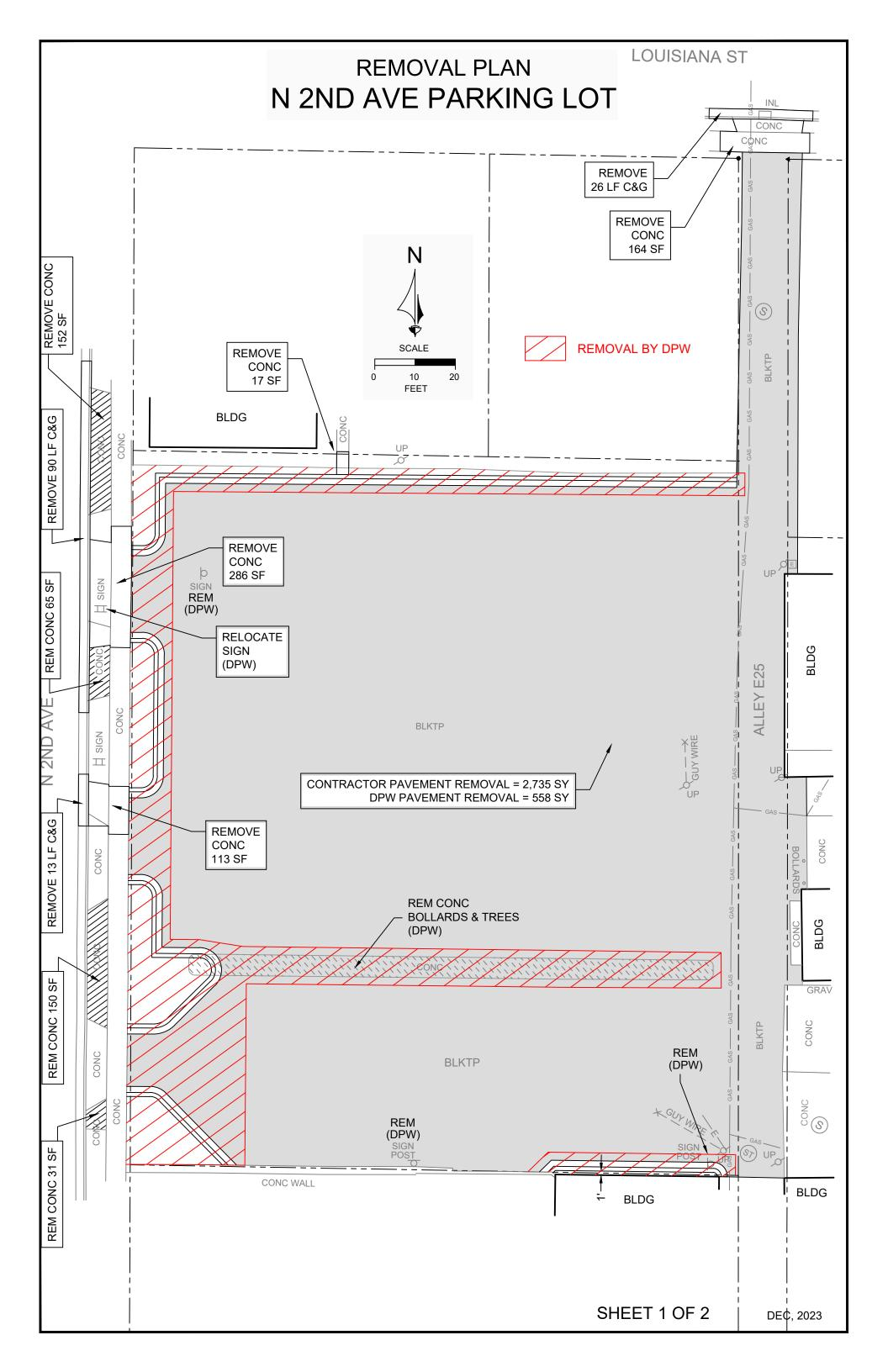


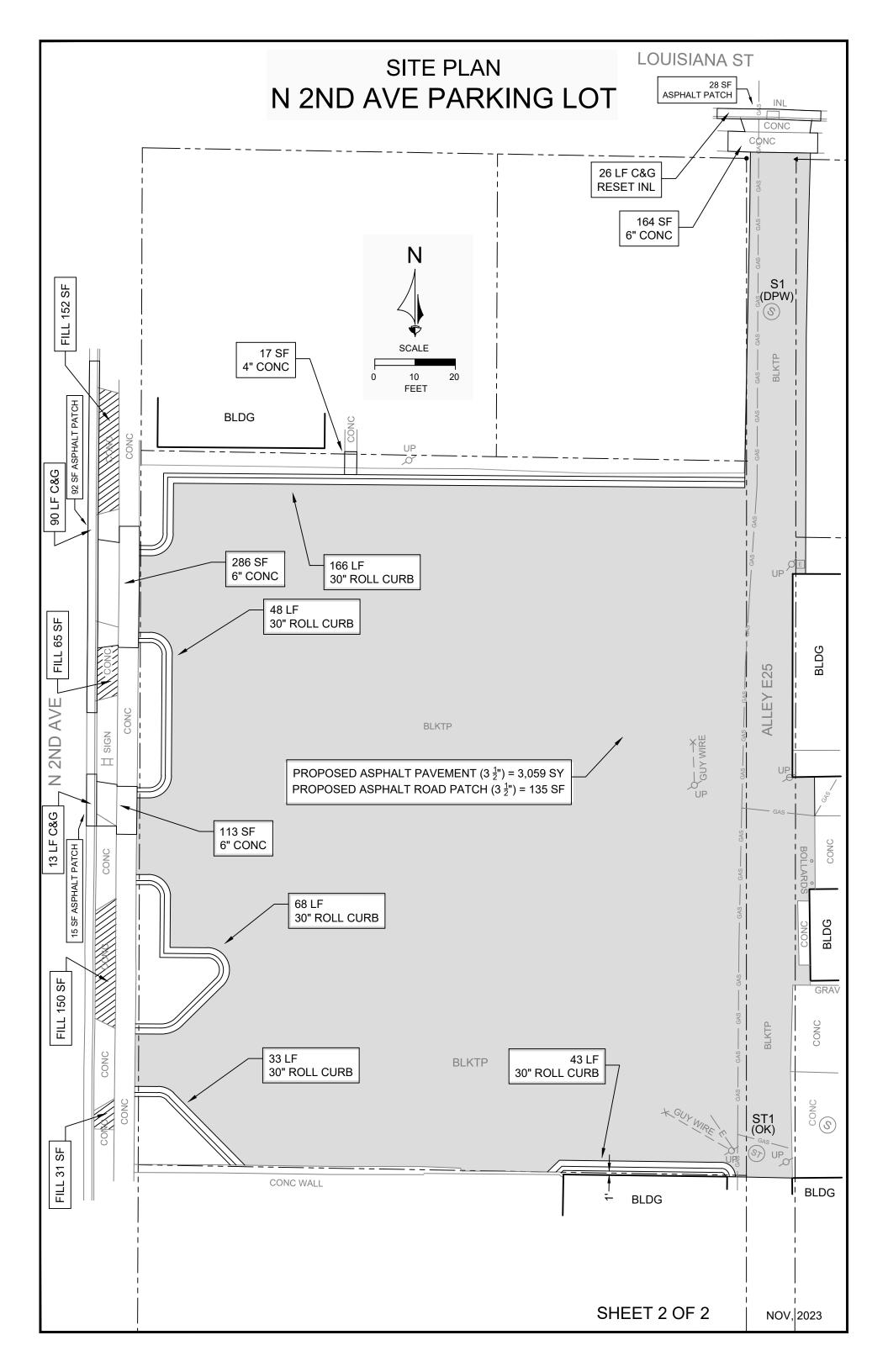


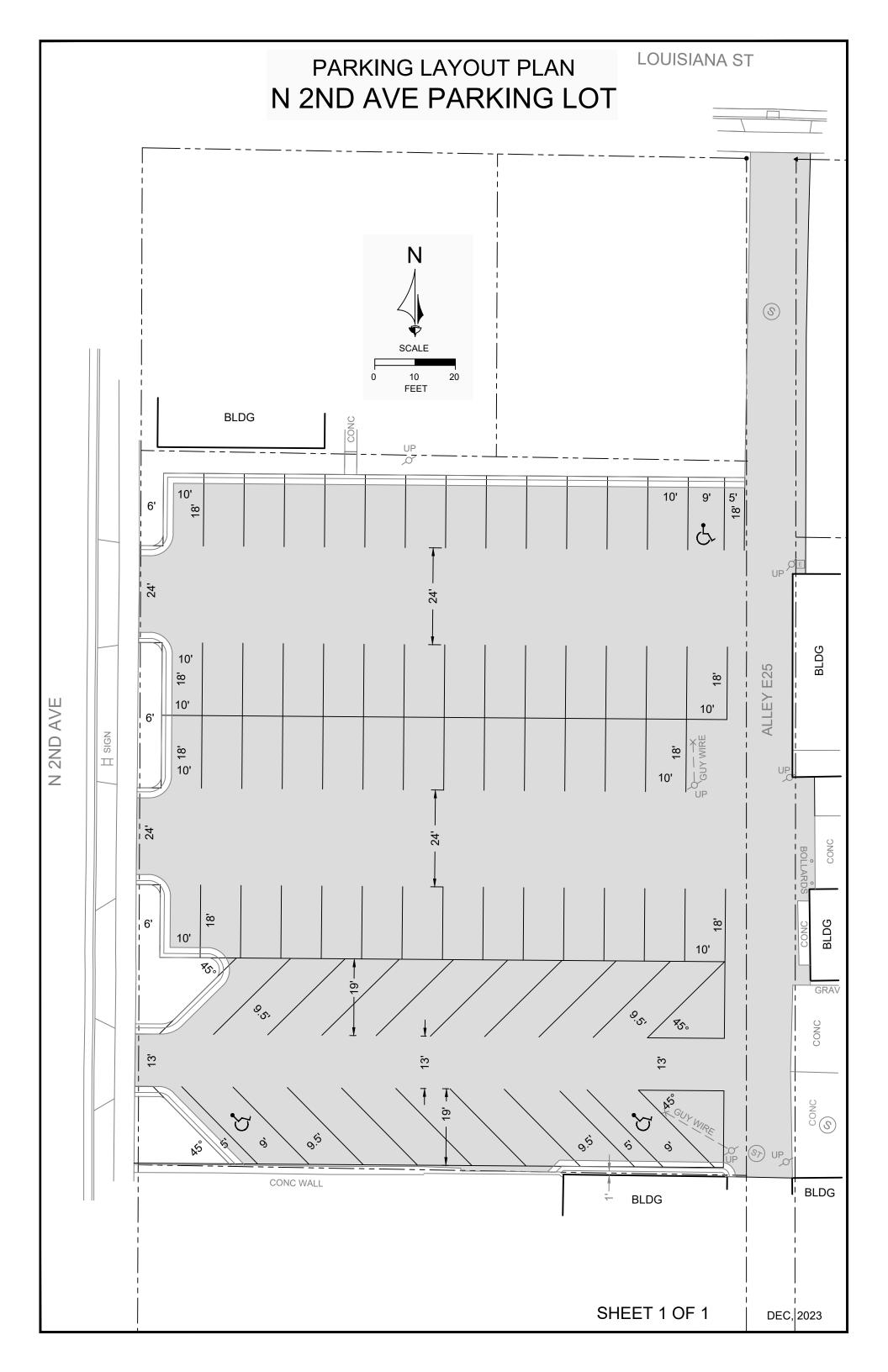


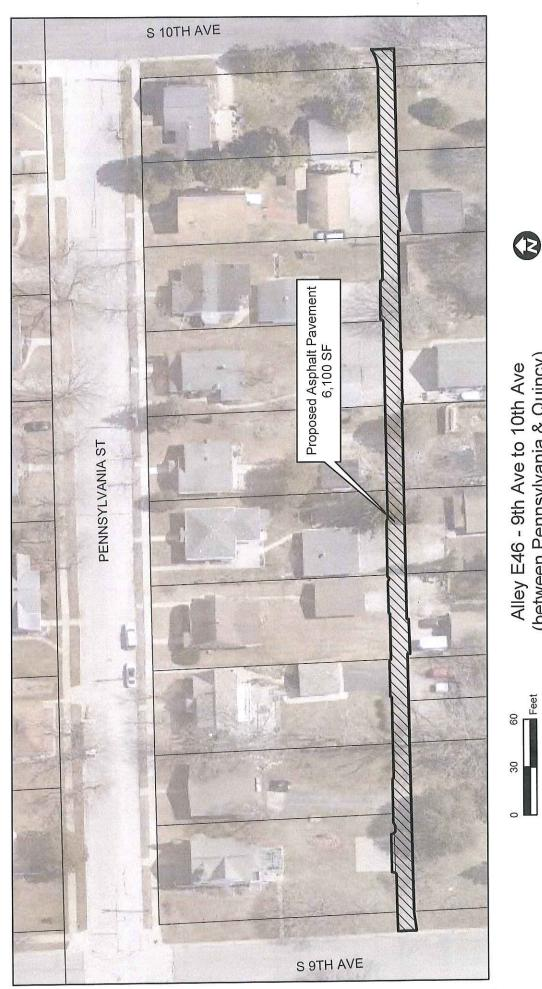













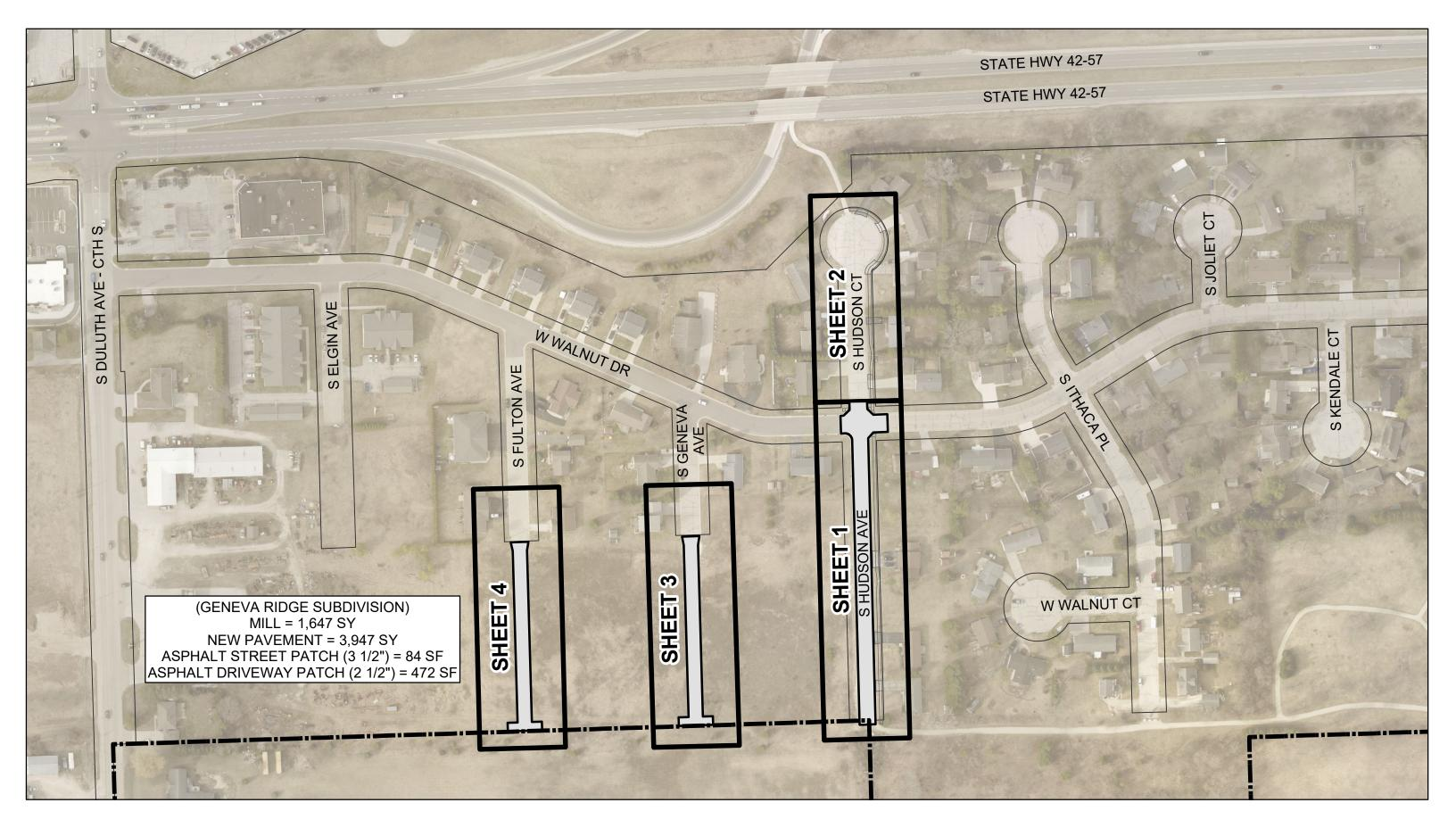








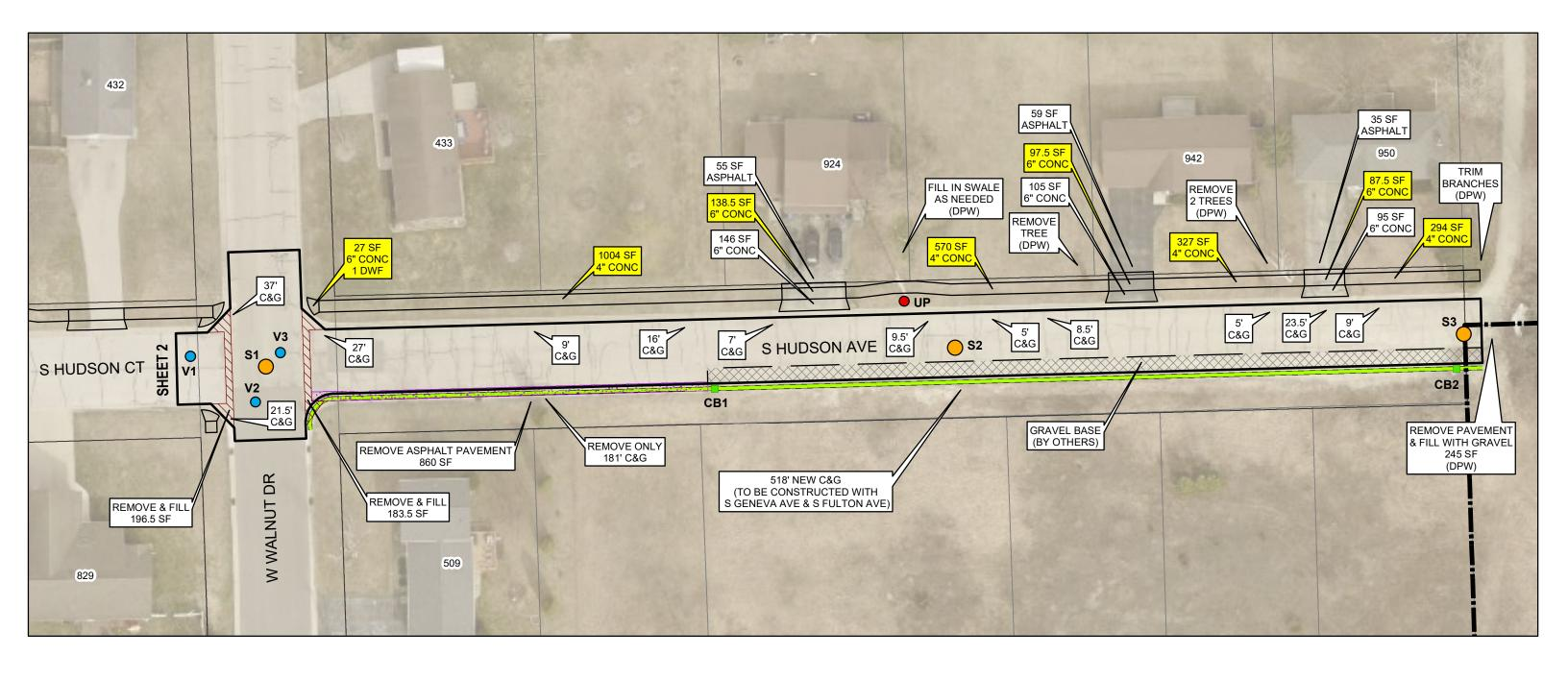


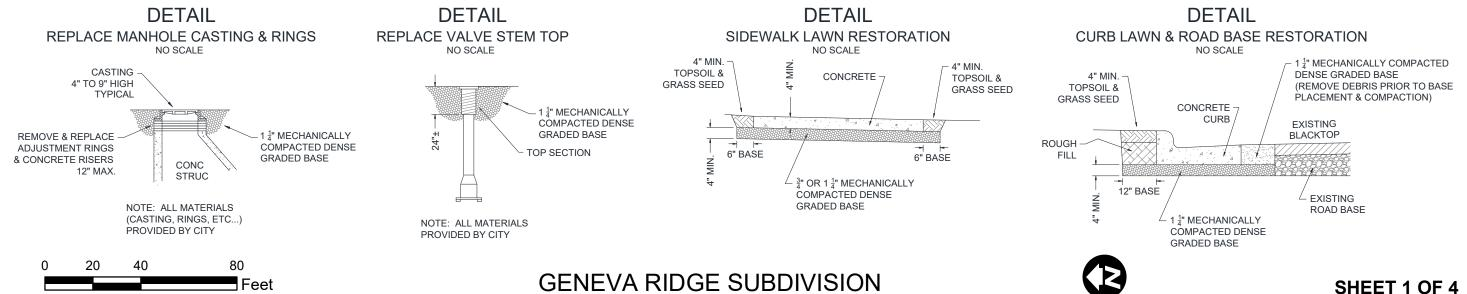


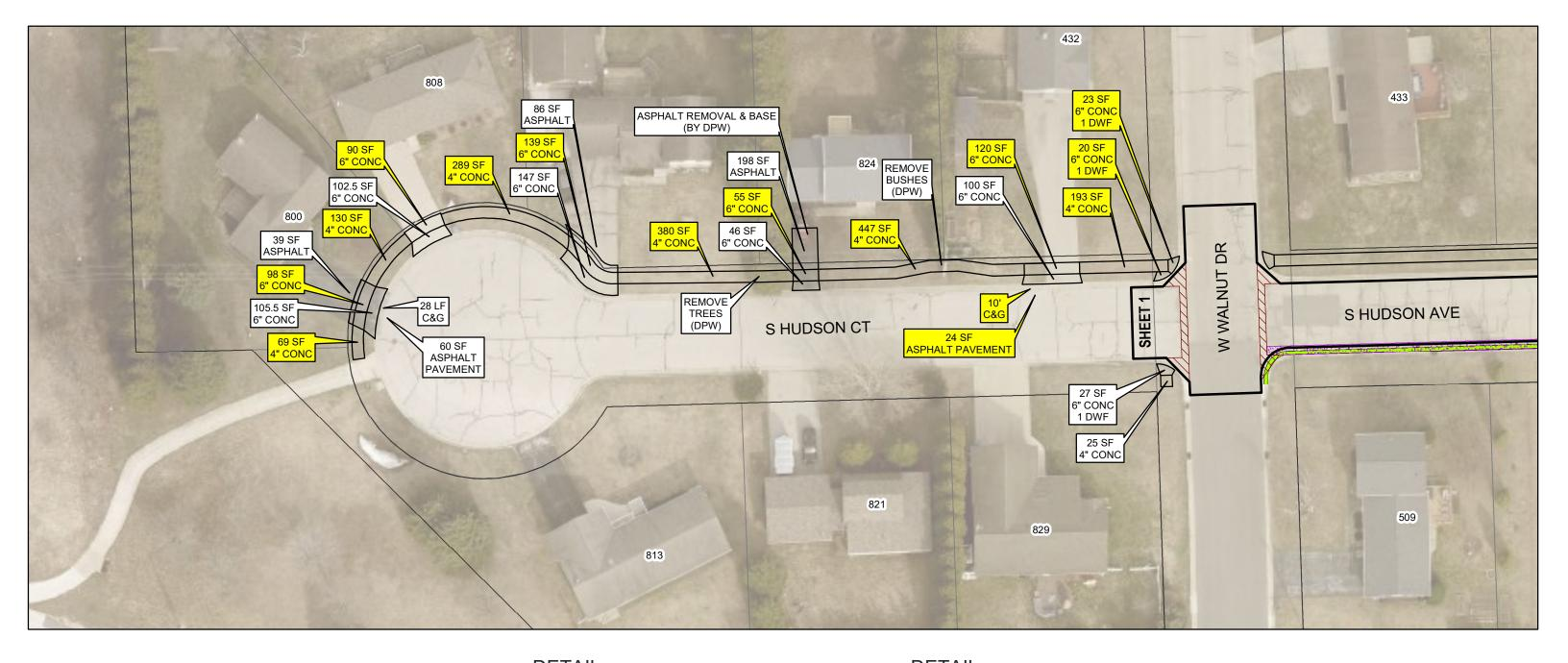


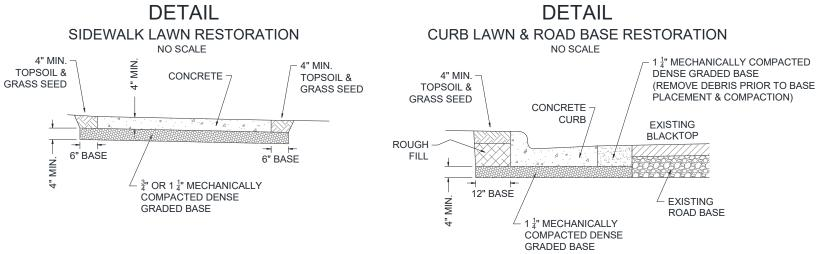
COVER SHEET GENEVA RIDGE SUBDIVISION









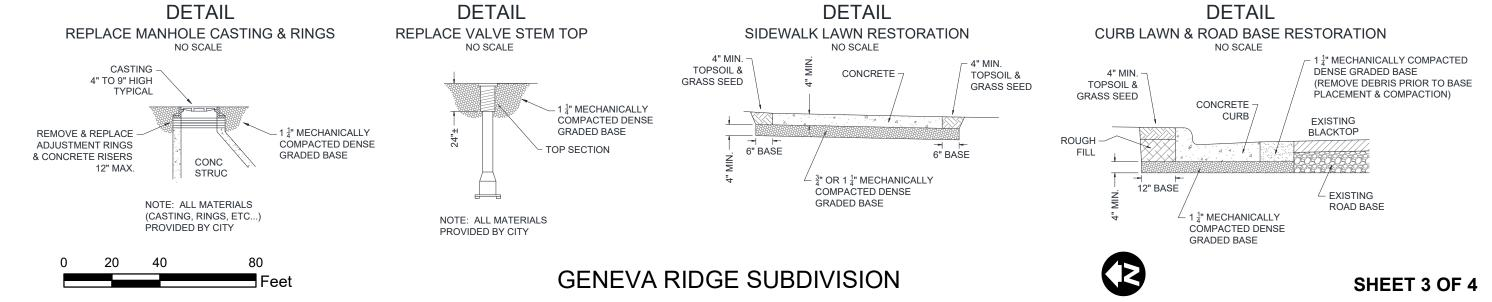




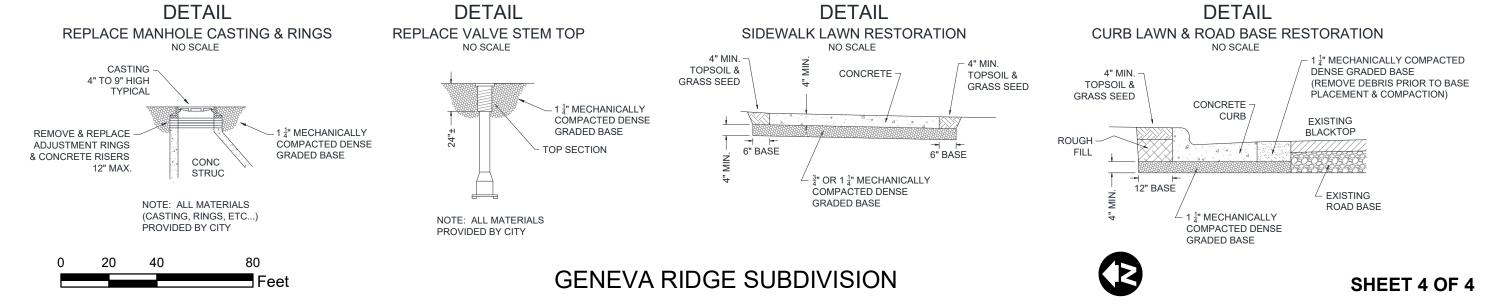
80

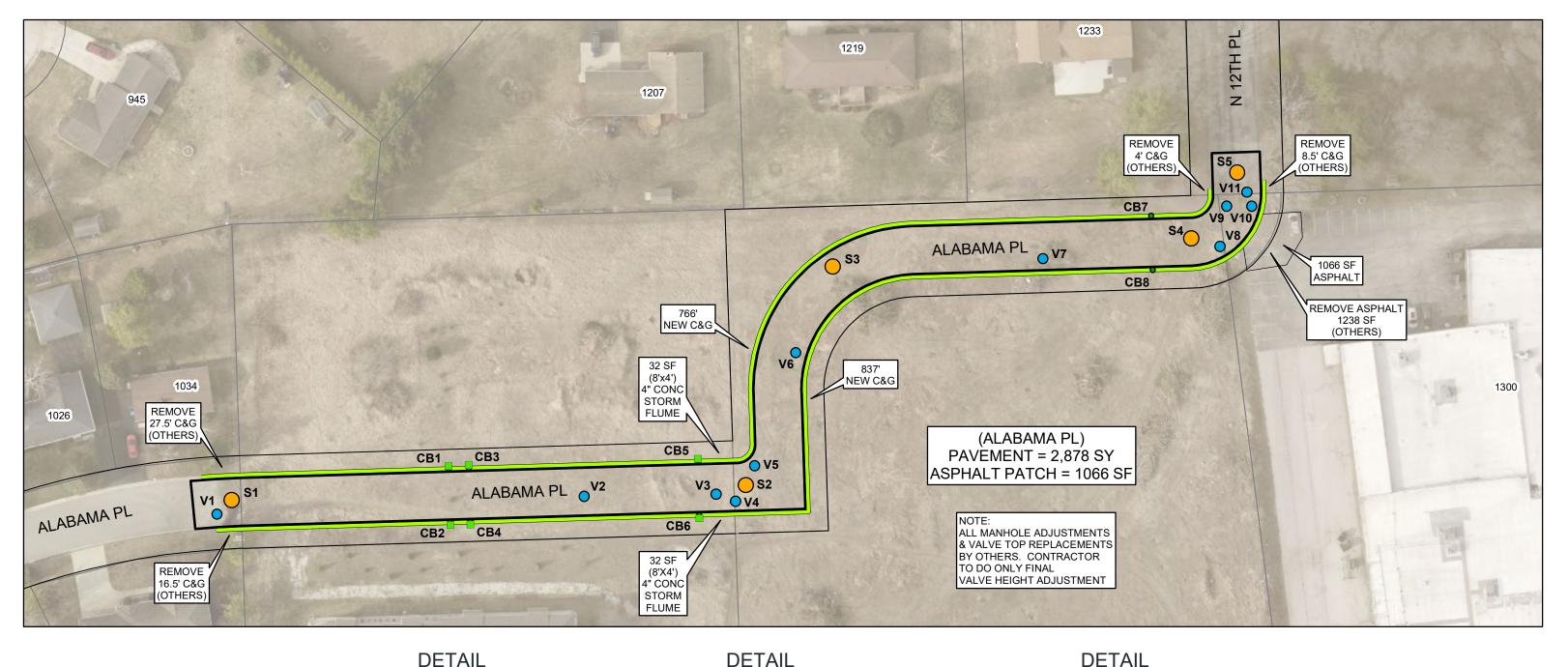
Feet

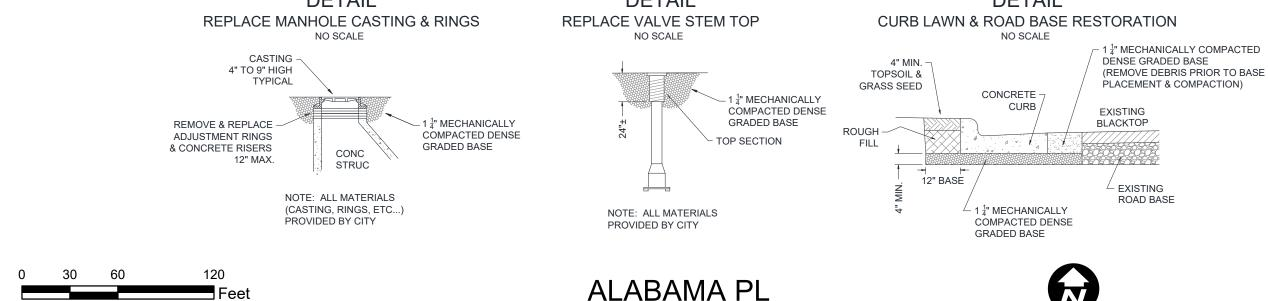






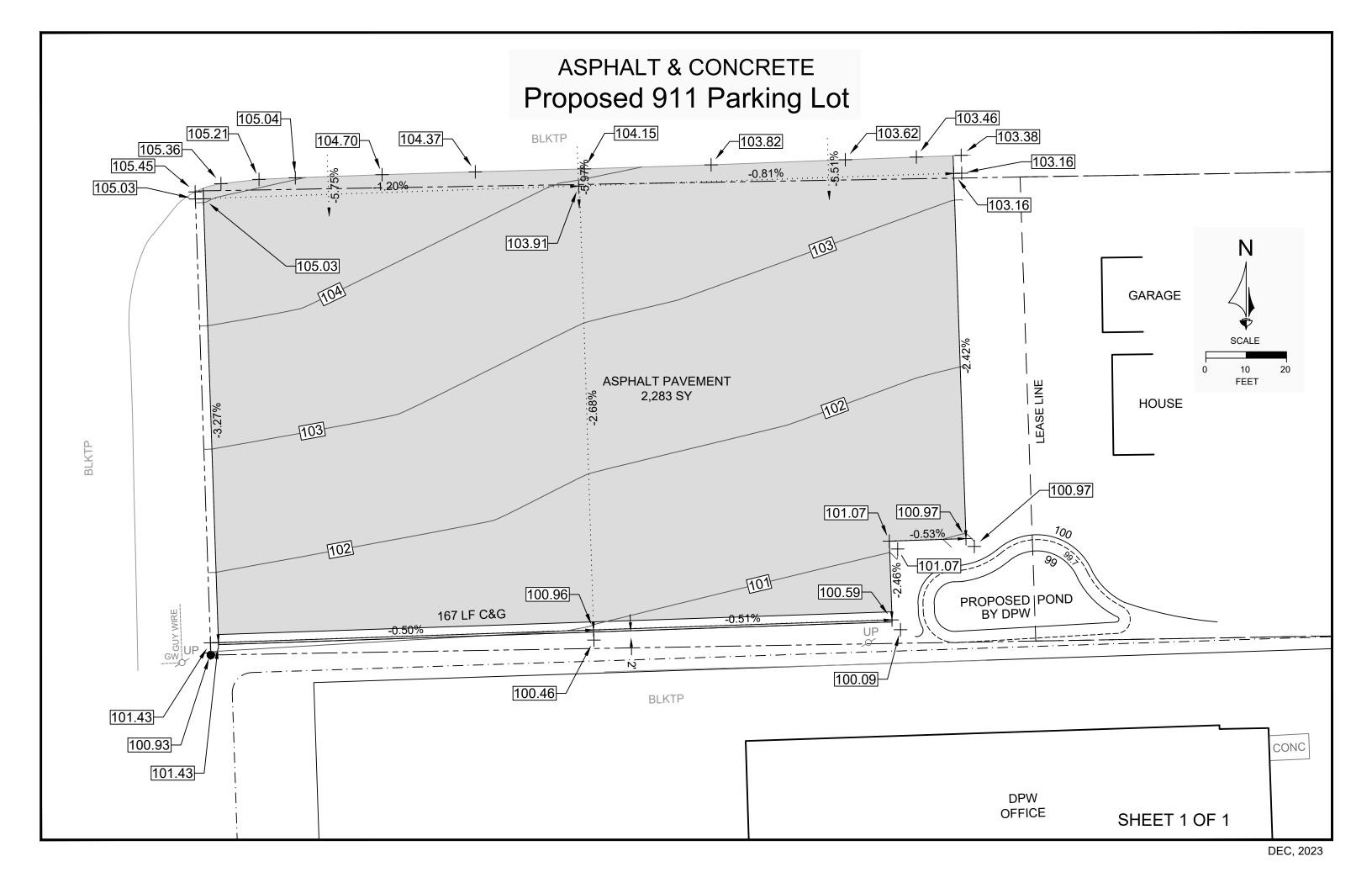






SHEET 1 OF 1

Feet



## PARKING LAYOUT & ISLANDS Proposed 911 Parking Lot BLKTP 19' 19' 19' 19' 19' **GARAGE** SCALE LEASE LINE FEET HOUSE 19' ASPHALT REMOVAL BY DPW 9.5 19' 19' 19' 19' 19.5' 19' PROPOSED POND (BY DPW) BLKTP CONC DPW OFFICE SHEET 1 OF 1