
Properties of Interest

COUNCIL

City of Stanton

APN: 131-592-21



Property owner information:


Sanh Troung /Xa Cat 6435 Setting Sun Dr. Huntington Beach, CA 92648 **General Plan:** South Gateway Mixed-Use **Zoning:** General Commercial **Property Size:** 47,916 sq. ft. **Structures :** 20,532 sq. ft.

- North: Commercial General Shopping center, Harbor Pacific Plaza
- East: Commercial General Shopping center, Beach and Lampson Square
- **South:** Planned Development Single family homes
- West: High Density Residential Apartments, Pine Village





APN: 131-211-02



Property owner information:

Gamanlal B Patel 4631 Saloma Ave. Sherman Oaks, CA 91403 **General Plan:** General Mixed-Use **Zoning:** General Commercial **Property Size:** 31,799 sq. ft. **Structures :** 1,764 sq. ft. **Adjacent Properties:** (Zone/Use)

- North: Commercial General Gas station, Shell
- **East:** Residential Estate- Single family homes
- South: Planned Development Restaurant, Venus Lounge
- West: Single-Family Residential-Single family homes





APN: 131-101-01



Property owner information:

Stanton Corner LLC. 11100 Beach Blvd. Stanton, CA 90680 **General Plan:** General Mixed-Use **Zoning:** Industrial General **Property Size:** 18,295 sq. ft. **Structures :** n/a **Adjacent Properties:** (Zone/Use)

- North: Commercial Neighborhood–Commercial, Speedy Cash
- **East:** Industrial General- Manufacturing, Orco Block)
- **South:** Commercial Neighborhood–Vacant lot
- West: Commercial General-Shopping center, Bright Now Dental, Food 4 Less, McDonalds, T-Mobile, Bank of the West, and fast-food take-outs.





APN: 131-101-05 & 131-101-16



Property owner information:

- Stanton Corner LLC.
 11100 Beach Blvd.
 Stanton, CA 90680
 General Plan: General Mixed-Use
 Zoning: Industrial General
 Property Size: 8,276 sq. ft. & 18,295 sq. ft.
 Structures : n/a
 Adjacent Properties: (Zone/Use)
- North: Industrial General Vacant lot
- **East:** Industrial General- Manufacturing (Orco Block)
- **South:** Open Space–Offices, Orco Block and Hardscape
- West: Commercial General-Shopping center, Bright Now Dental, Food 4 Less, McDonalds, T-Mobile, Bank of the West, and fast-food take-outs.





8042 KATELLA AVE.

APN: 131-101-21



Property owner information:

Stanton Land LLC.

11100 Beach Blvd.

Stanton, CA 90680

General Plan: General Mixed-Use

Zoning: Industrial General

Property Size: 300,564 sq. ft.

Structures: 1,968

- North: Industrial General Single family homes and office space
- East: Industrial General- Office and retail. Katella Business Park
- **South:** Open Space– Edison right-of-way
- West: Commercial General-Vacant lot





APN: 126-434-11; 126-434-12; 126-434-13



Property owner information:

Park Hyuncho 71 Gardenhouse Way

Irvine, CA 92620

General Plan: General Mixed-Use

Zoning: Commercial Neighborhood

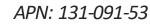
Property Size: 13,068 sq. ft.


Structures: 1,740 sq. ft.

- North: Commercial Neighborhood-Automotive repair, Best Tint
- East: Industrial General- Tool Repair
- South: Commercial Neighborhood Restaurant, Mr. Lee BBQ
- West: Commercial Neighborhood-Auto parts, NAPA Auto Parts









Property owner information:

Padilla Brothers 11221 Beach Blvd. Stanton, CA 90680 **General Plan:** General Mixed-Use **Zoning:** Commercial General **Property Size:** 13,068 sq. ft. **Structures :** 4,000 sq. ft.

- North: Commercial General –Automotive sales, Mother Trucker Truck Accessories
- East: Specific Plan- Restaurant, II Restaurant Garage
- South: Commercial General Motel, Jade Place
- West: Public Institutional School, Carver Elementary School





APN: 131-091-22



Property owner information: Chou Dachen/Wang Li 11231 Beach Blvd. Stanton, CA 90680 General Plan: General Mixed-Use Zoning: Commercial General Property Size: 20,038 sq. ft. Structures : 9,249 sq. ft. Adjacent Properties: (Zone/Use)

- North: Commercial General –Bar and Nightclub
- South: Commercial General Restaurant
- East: Specific Plan-Restaurant
- West: Public Institutional School








APN: 131-411-21


Property owner information:State of California12000 Beach Blvd.Stanton, CA 90680General Plan: General Mixed-UseZoning: Commercial GeneralProperty Size: 17,424 sq. ft.Structures : 5,200 sq. ft.Adjacent Properties: (Zone/Use)

- North: Commercial General Retail, Walgreens
- East: Commercial General-Restaurant, Alberto's Mexican Food
- South: Commercial General Vacant lot
- West: Commercial General–Shopping center, Playa Galleria Shopping Center





APN: 126-568-05



Property owner information: Benalder Inc. 12142 Silver Fox Rd. Los Alamitos, CA 90720 General Plan: General Mixed-Use Zoning: Industrial General Property Size: 7,405 sq. ft. Structures : 1,274 sq. ft. Adjacent Properties: (Zone/Use)


- North: Commercial Neighborhood-Restaurant, La Parilla Guacamole Grill
- **East:** Industrial General-Office, Single family home
- South: General Mixed-Use-Vacant lot
- West: Commercial Neighborhood-Gasstation, Chevron





8024 ORANGEWOOD AVE.

APN: 131-211-33

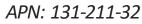



Property owner information: B Dog LLC 200 Main St. #206 Huntington Beach, CA 92648 **General Plan:** General Mixed-Use **Zoning:** Commercial General Property Size: 22,216 sq. ft. Structures: 7,840 sq. ft. Adjacent Properties: (Zone/Use)

- North: Specific Plan- Gas Station, Arco
- East: High Density-Apartments, Orange Creek
- **South:** Low- Density Residential-Single family home, and car dealership, Gaynor Imports
- West: Commercial General -Gas station, Shell









Property owner information:Best California Gas LTD13116 Imperial Hwy.Santa Fe Springs, CA 90670General Plan: General Mixed-UseZoning: Commercial GeneralProperty Size: 14,810 sq. ft.Structures : 1,050 sq. ft.Adjacent Properties: (Zone/Use)

- North: Commercial General-Gas station, Arco
- East: Commercial General-Small shopping center
- South: Commercial General-Car dealership, Gaynor Imports
- West: Parks & Recreation-Single-family homes







APN: 131-482-19



Property owner information: SB Good Fortune 324 Broad Ave. Ridgefield, NJ 07657 General Plan: South Gateway Mixed-Use Zoning: Commercial General Property Size: 29,185 sq. ft. Structures : 2,420 sq. ft. Adjacent Properties: (Zone/Use)

- North: Commercial General Mixed-use
- **East:** Commercial General- Townhomes, Stanton Square
- South: Commercial General-Offices, Beach Professional
 Plaza
- West: Commercial General-Commercial, Wholesale Tiny
 Homes



